

Population 12,000, Prevailing Winds S.W.

WATER FACILITIES

Water works owned and operated by Valparaiso Home Water Co. Water supply from Flint Lake. Pump house located on Flint Lake, three miles N.E. of Court Ho. One Gaskill duplex pump, capacity 1 1/2 million galls. and one Deane duplex pump, (16 x 10 1/4 x 10) capacity one million galls. per diem. 9" and 7" suction pipes, 12" discharge main. Pumps draw from reservoir which is filled by gravity pressure. Also a Filtration plant with a capacity of 1,200,000 galls. per diem.

About 20 miles of Wykoff wooden water pipes, 4" to 12" diam. Water works and mains installed in 1885, additions made yearly. 118 double hydrants. Direct pressure averaging 30 lbs. with fire pressure of 70 lbs. per sq. inch. Average daily consumption 750,000 galls. Telephone connection with pumping station.

FIRE DEPARTMENT

Volunteer one chief and 12 men. Two paid men on constant duty. Two horses. Electric fire alarm system, 32 boxes. Alarm bell connected with each fireman's residence.

One 2 horse hose wagon, carrying 1650 ft. 2 1/2" cotton rubber lined hose in good condition and two 25 ft. extension ladders. One hook & ladder truck carrying one 40 ft. two 30 ft. and one 20 ft. extension ladders. Two hand chemical fire extinguishers.

One sub-station with three hose carts and 350 ft. 2 1/2" cotton rubber lined hose in good condition.

Grades - rolling. Streets partly brick paved. Public lights electric arc.

Insurance Maps of VALPARAISO Sanborn Map Company PORTER COUNTY INDIANA SCALE 50 FT. TO AN INCH 11 BROADWAY, NEW YORK

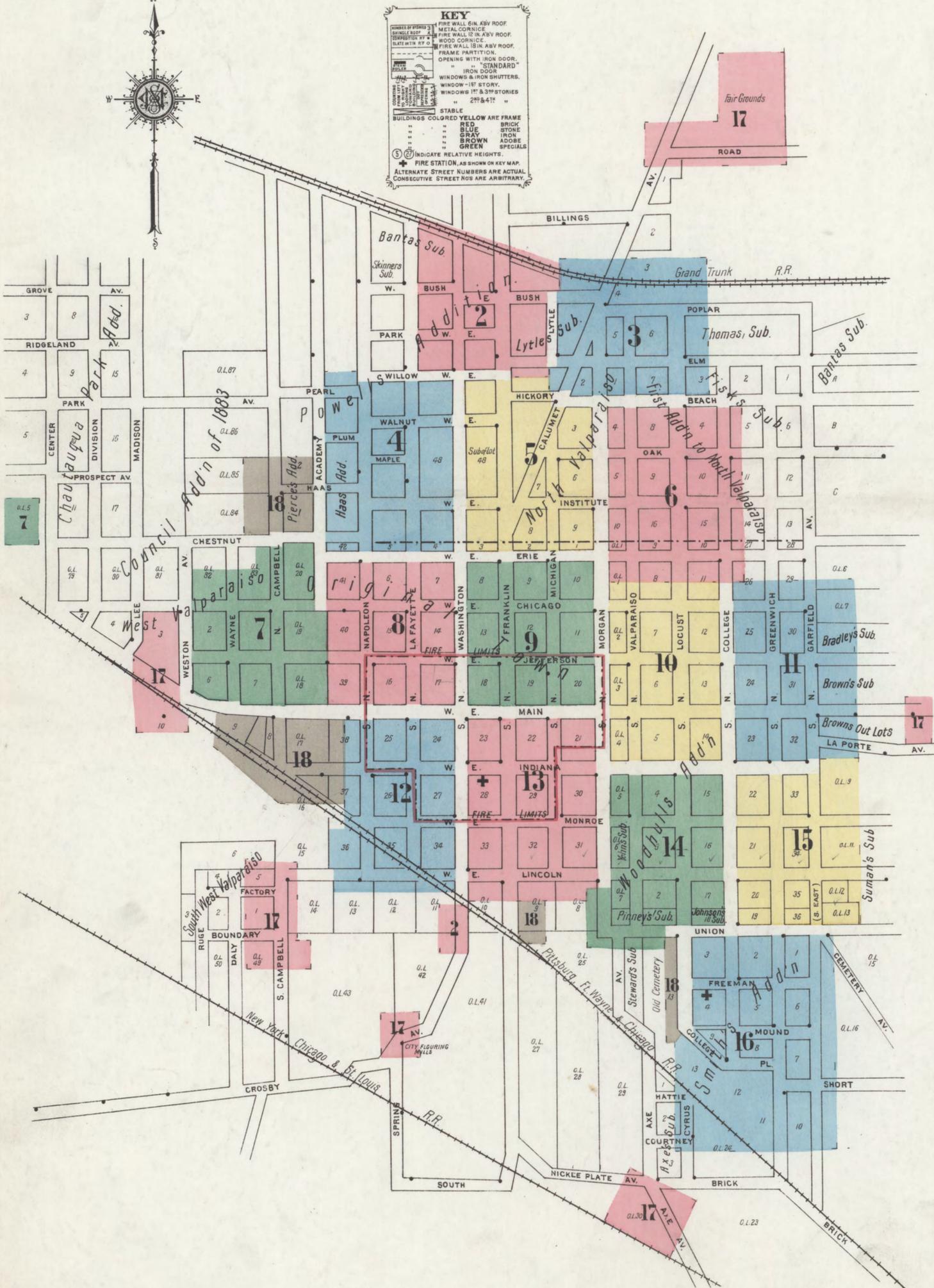
Nov. 1910

Copyright 1911, by the Sanborn Map Co.

© C. L. F. 18988



KEY FIRE WALL, GIN, KBY ROOF METAL CORNICE... BUILDINGS COLORED YELLOW ARE FRAME BRICK... FIRE STATION, AS SHOWN ON KEY MAP.



INDEX.

Table with columns for STREET, SHEET, and SHED. Lists streets like Laporte Ave., Lincoln Ave., etc., and their corresponding sheet numbers.

\* Indicates only one side of Street shown.

Map Division Library of Congress

Flint Lake

Ice Hs

Nov. 1910.  
**VALPARAISO**  
IND.

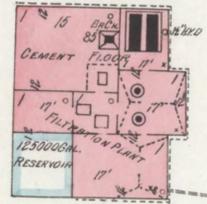
VALPARAISO HOME WATER CO.  
WATER WORKS.

Located 3 Miles N.E. of Courthouse.

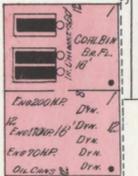
No Exposure Any Side.

S. WASHINGTON

VALPARAISO LIGHTING CO.  
RUN DAY & NIGHT EMER ON DUTY  
CONSTANTLY HEATS STEAM - FUEL OIL  
LIGHTS ELEC. I.E.P. NO FIRE APP.

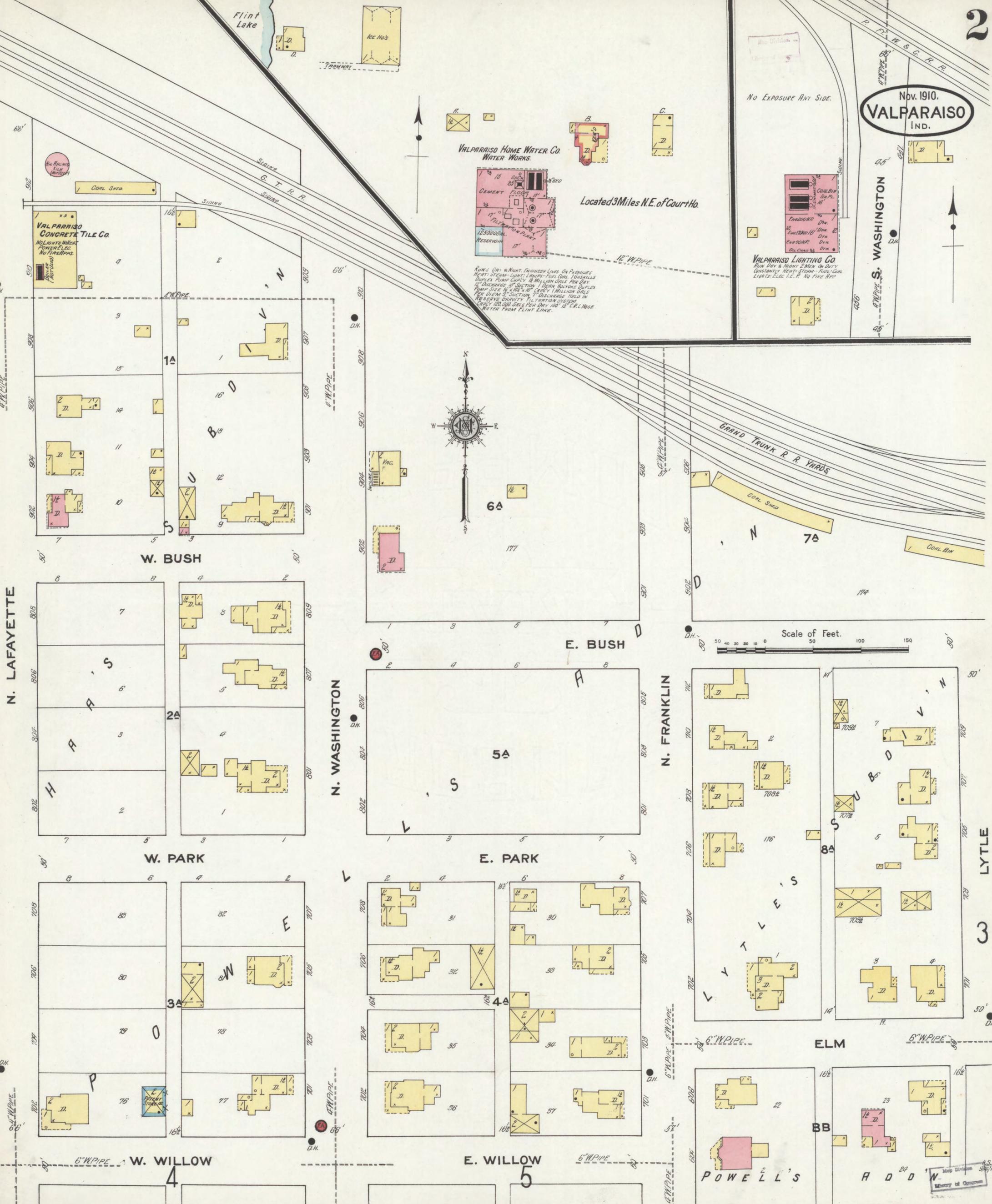


RUNS DAY & NIGHT EMERGEN LINES ON PREMISES  
HEAT - STEAM - LIGHT - LAMP - FUEL OIL - ICE MILLS  
DUPLX PUMP CAPCY 18 MILLION GALS PER DAY  
DISCHARGE SECTION 1 1/2 IN. WYDOME DUPLX  
PUMP SIZE 16 X 10 1/2 X 10 CAPCY 1 MILLION GALS  
PER DIEM 6" SUCTION 7" DISCHARGE HELD IN  
RESERVE GRAVITY FILTRATION SYSTEM  
CAPCY 100,000 GALS PER DAY AND 1/2" C.L. HOSE  
WATER FROM FLINT LAKE.

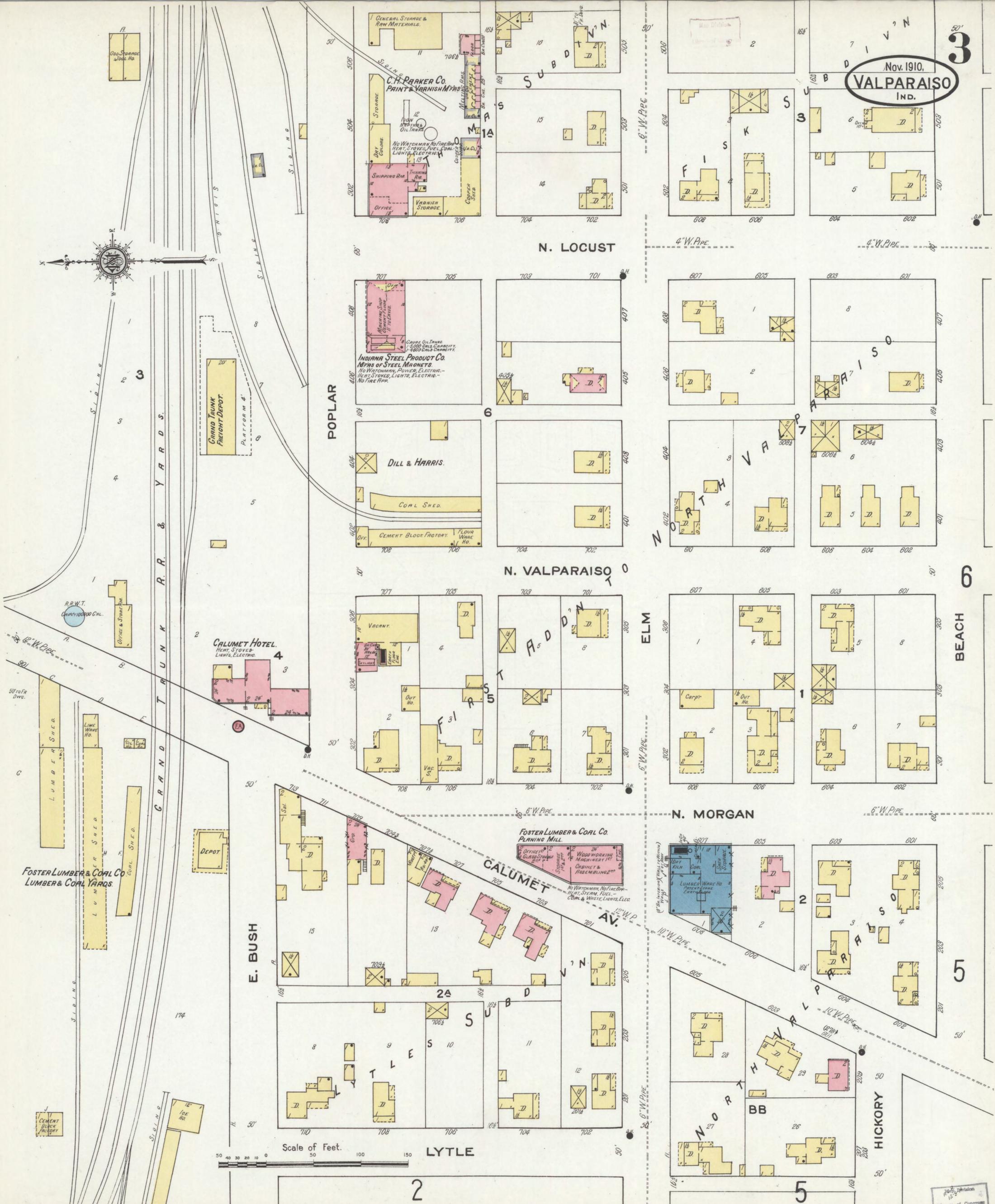


GRAND TRUNK R. R. YARDS

Scale of Feet.



Map Division  
Library of Congress



POPLAR

N. LOCUST

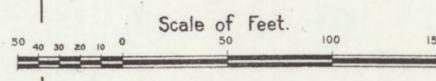
N. VALPARAISO

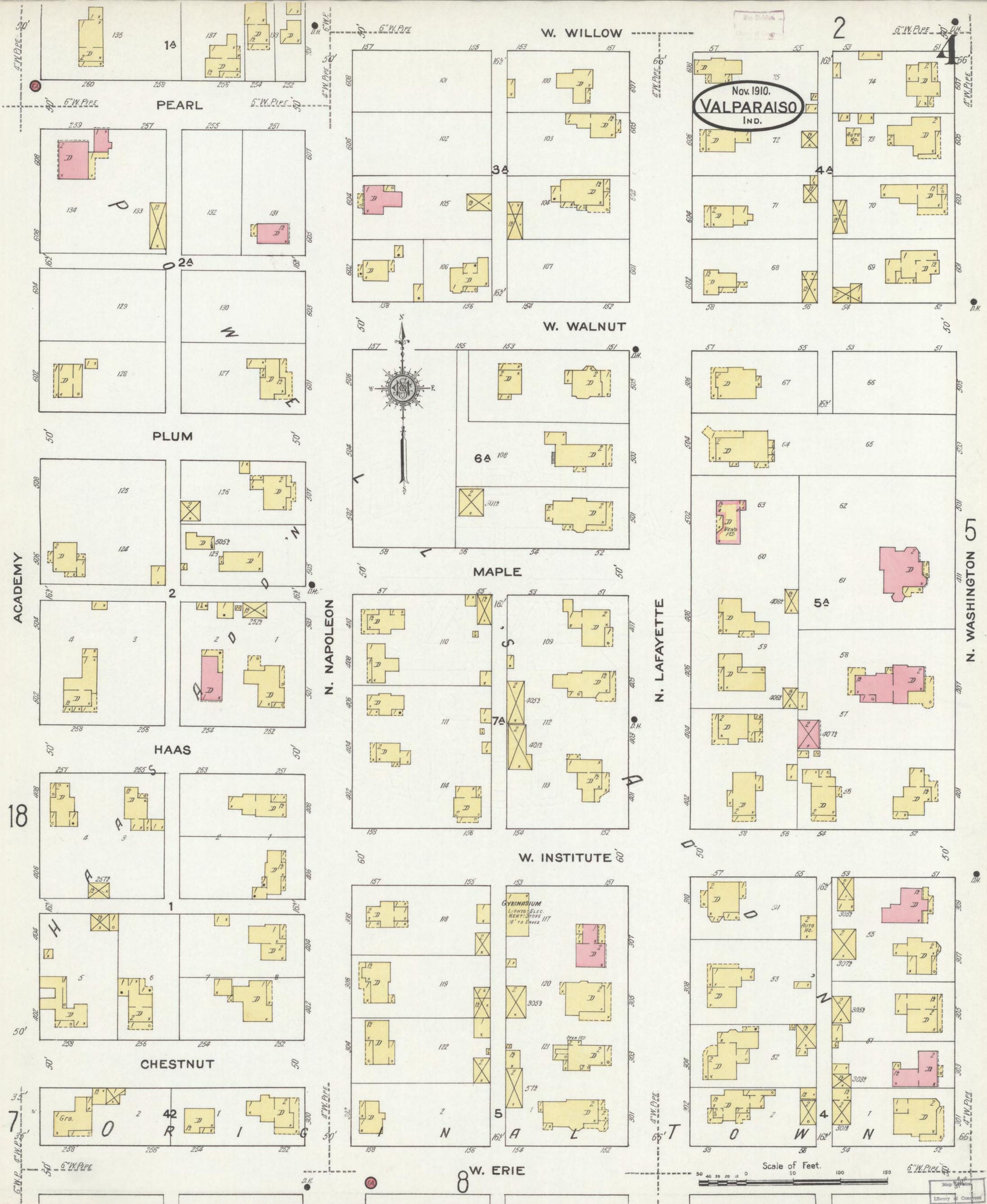
N. MORGAN

E. BUSH

HICKORY

LYTLE





Nov. 1910.  
**VALPARAISO**  
IND.



Scale of Feet.  
0 10 20 30 40 50 100 150

Library of Congress



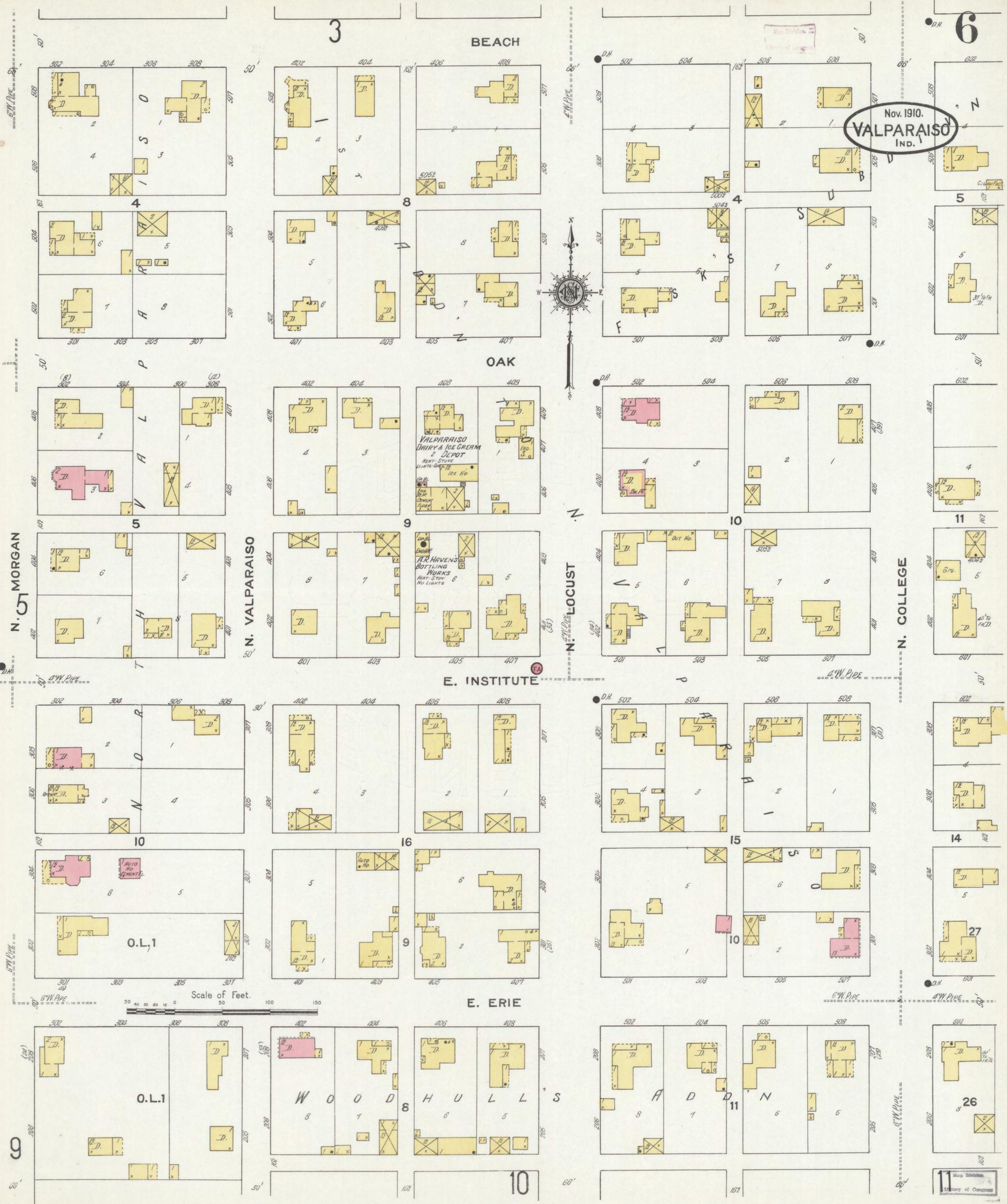
Nov. 1910.  
**VALPARAISO**  
IND.

BEACH

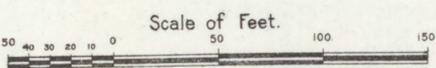

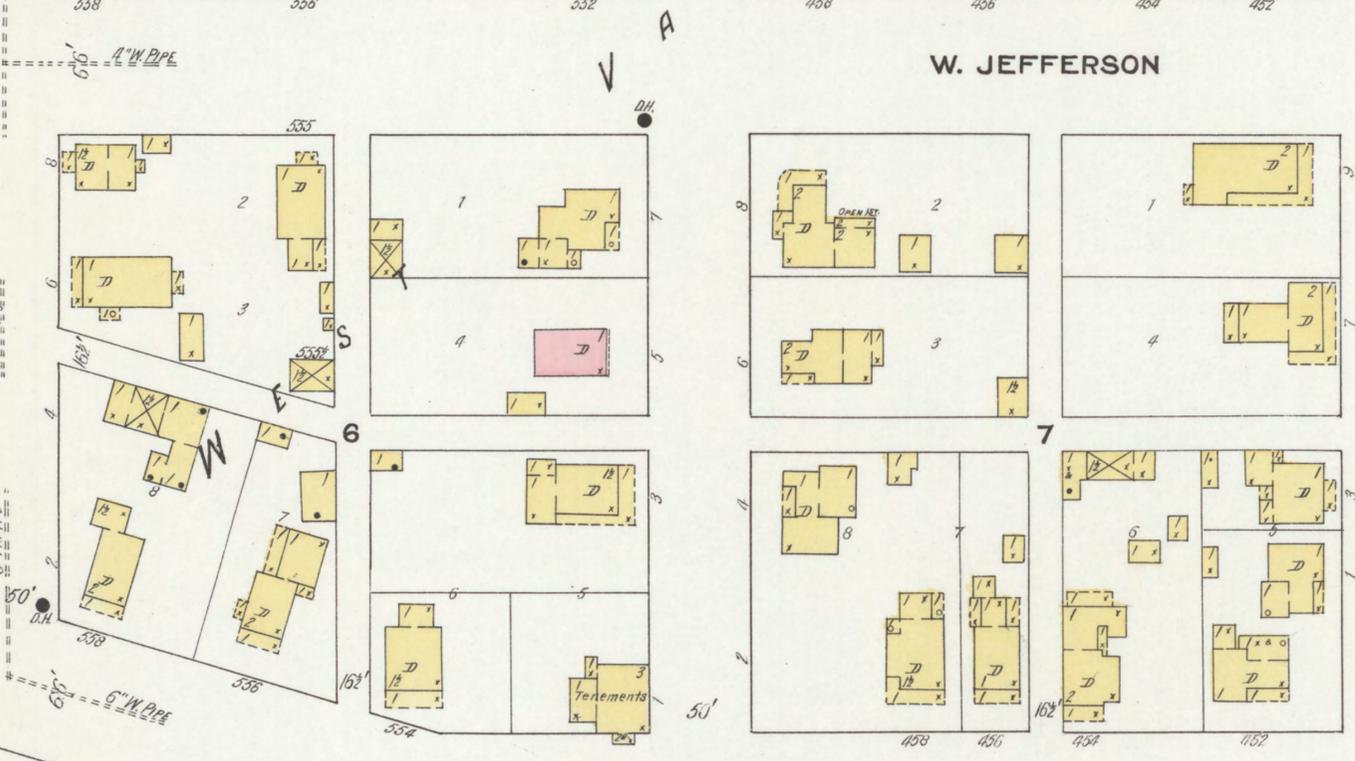
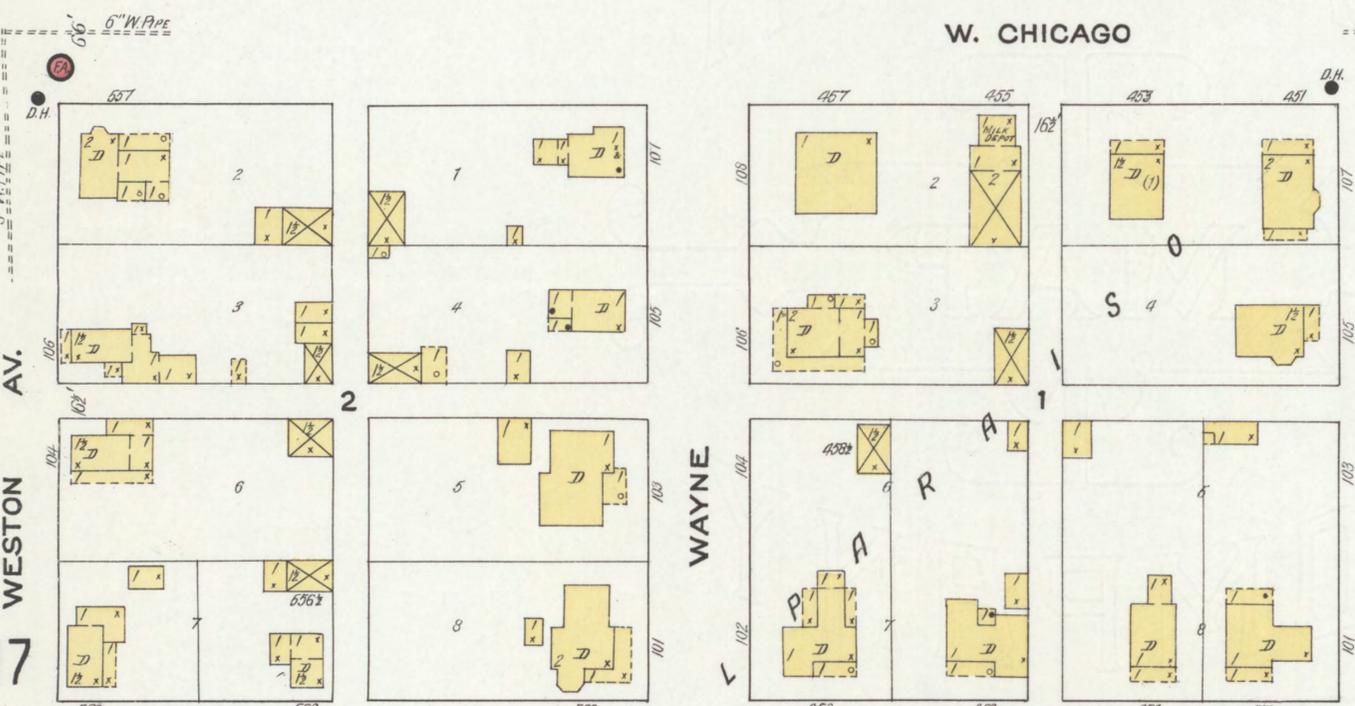
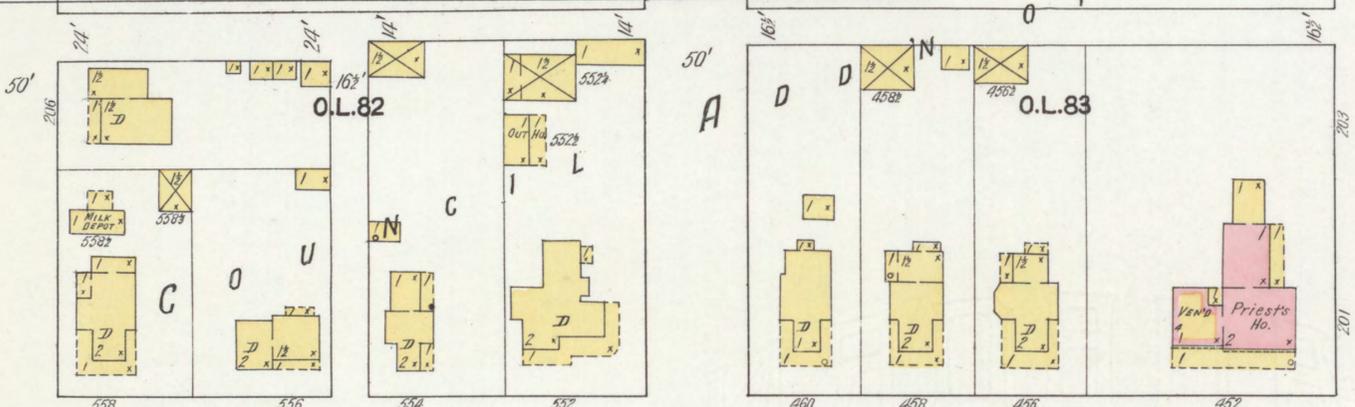
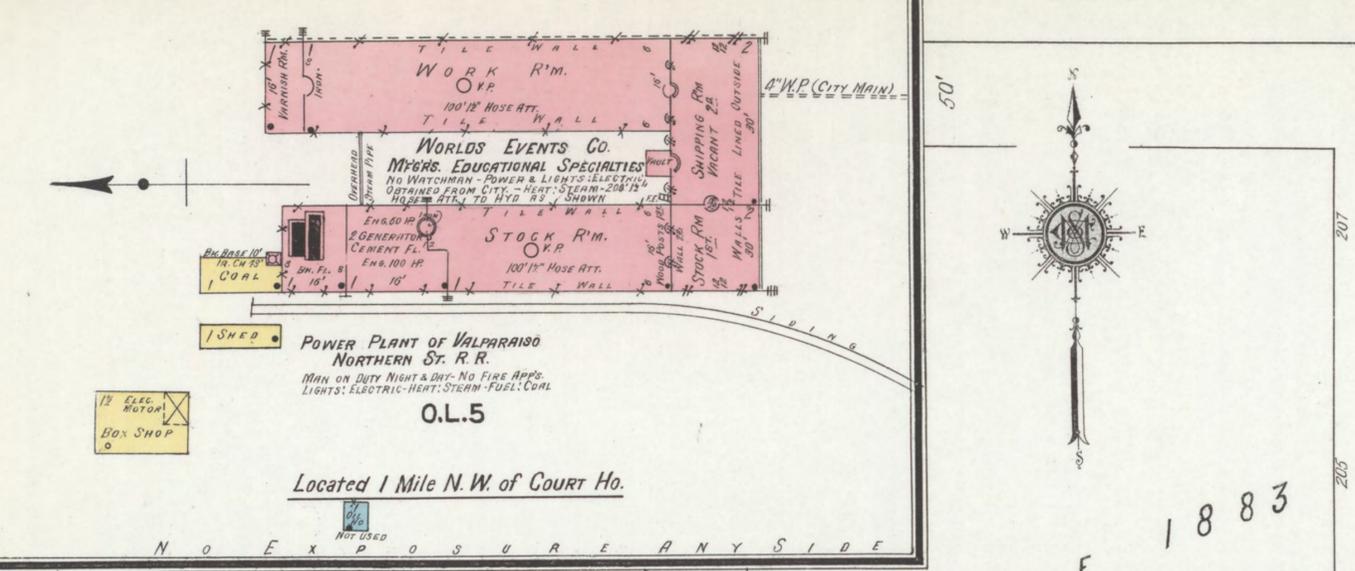
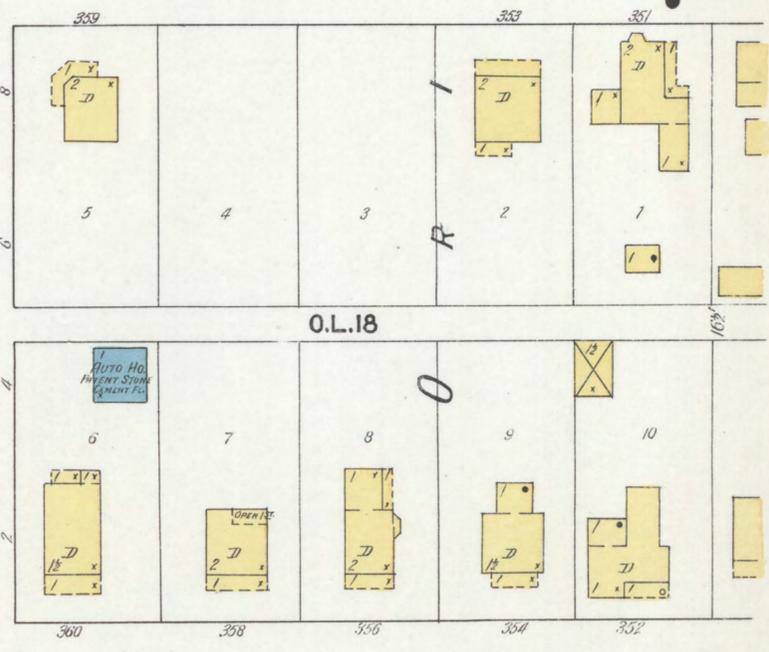
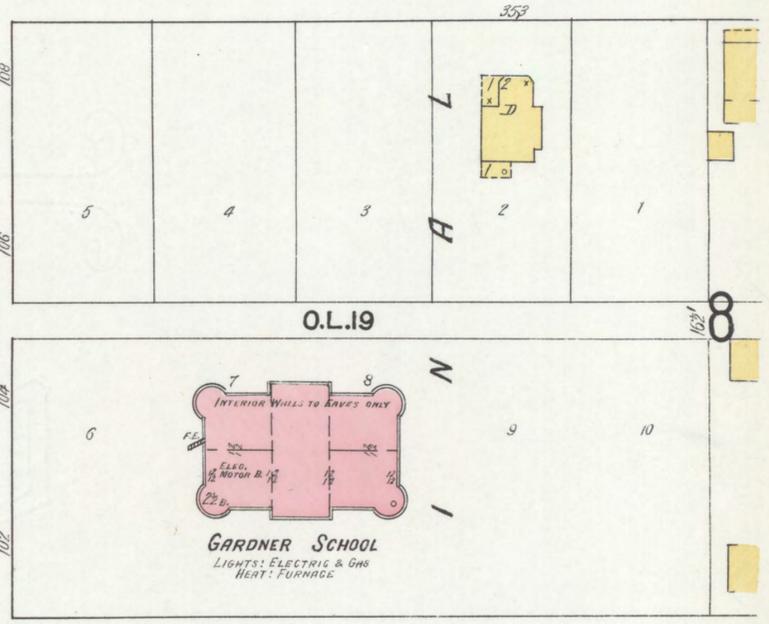
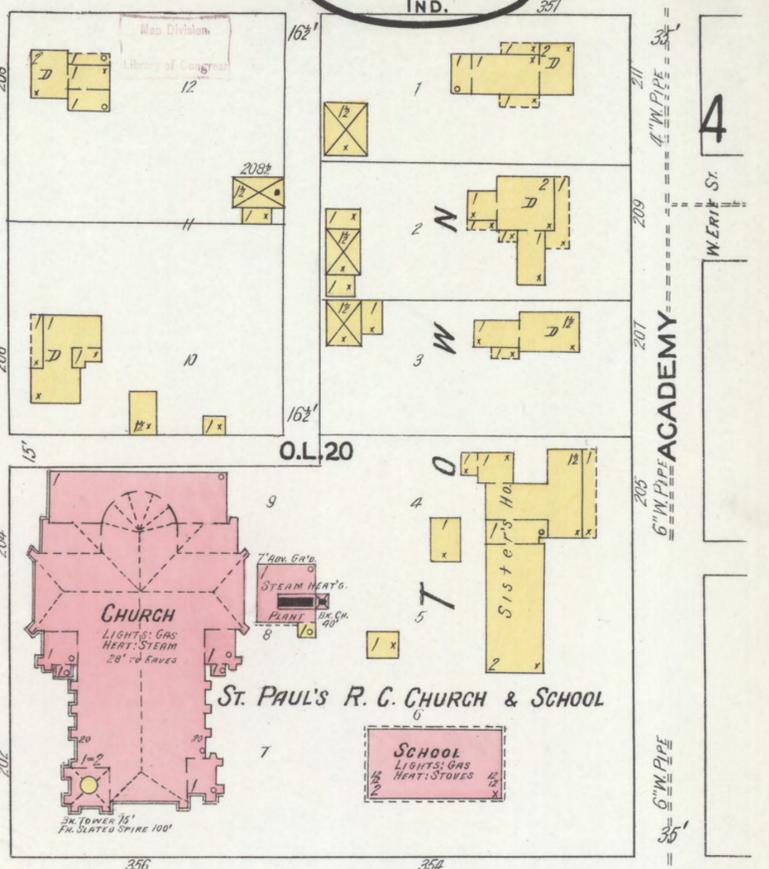
OAK

E. INSTITUTE

E. ERIE



Scale of Feet.  
0 50 100 150





4

W. ERIE

W. CHICAGO

W. JEFFERSON

W. MAIN

ACADEMY

N. NAPOLEON

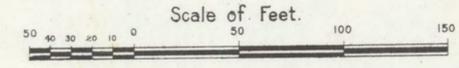
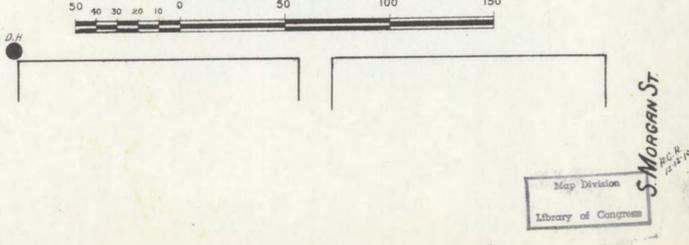
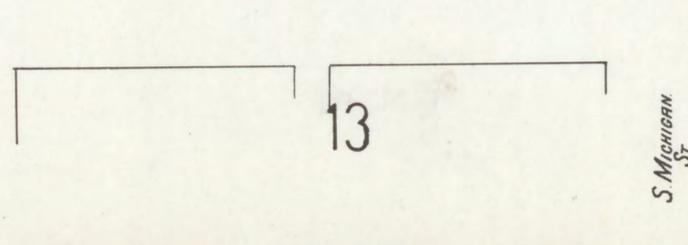

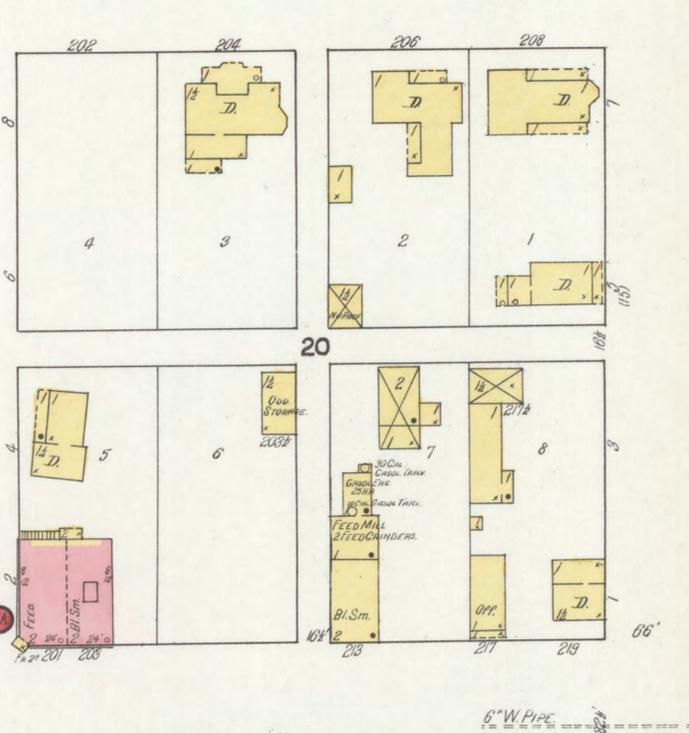
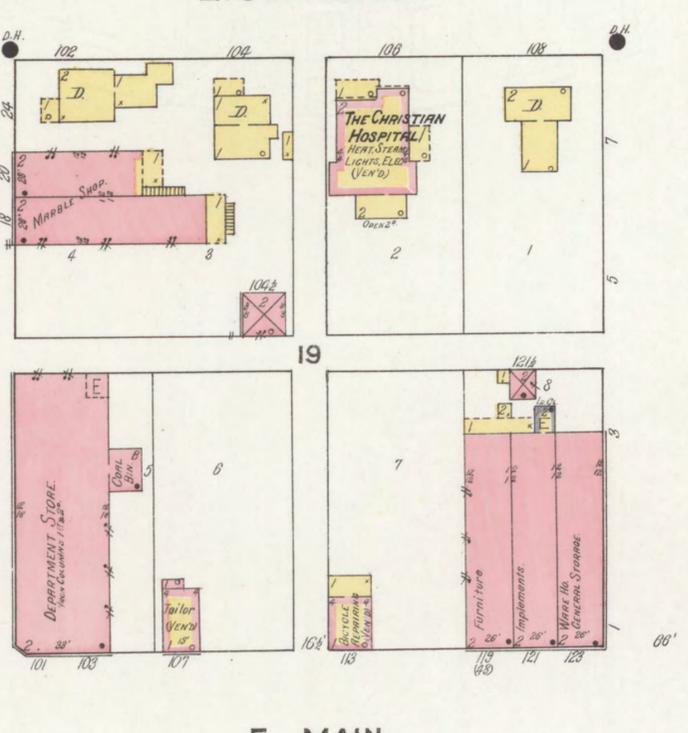
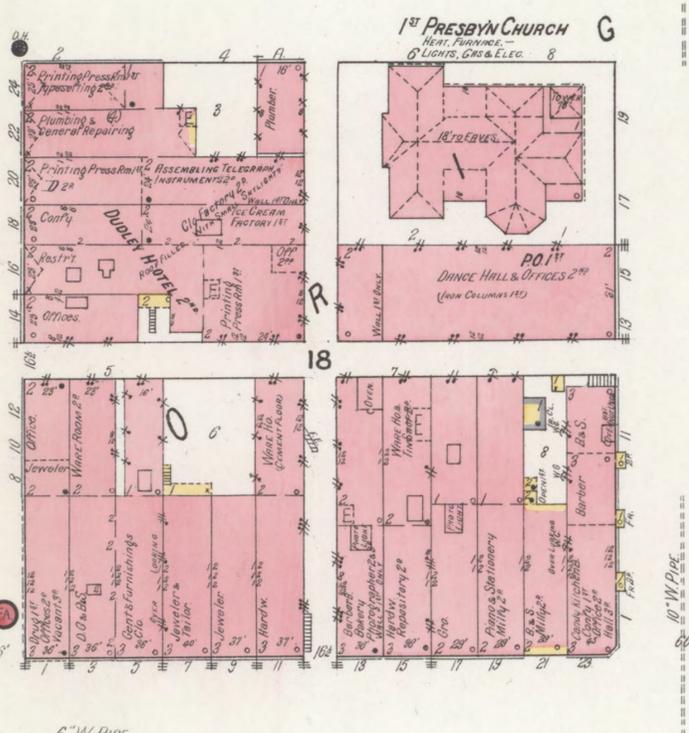
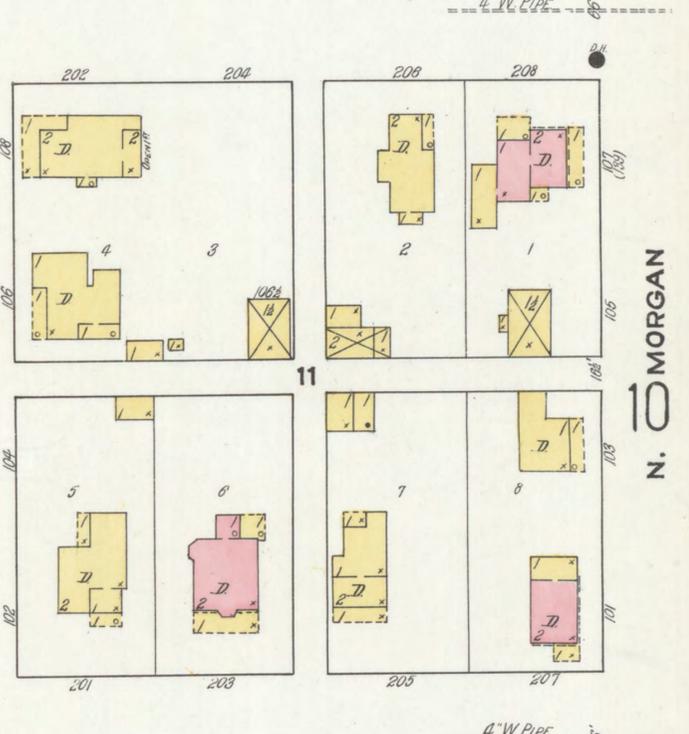
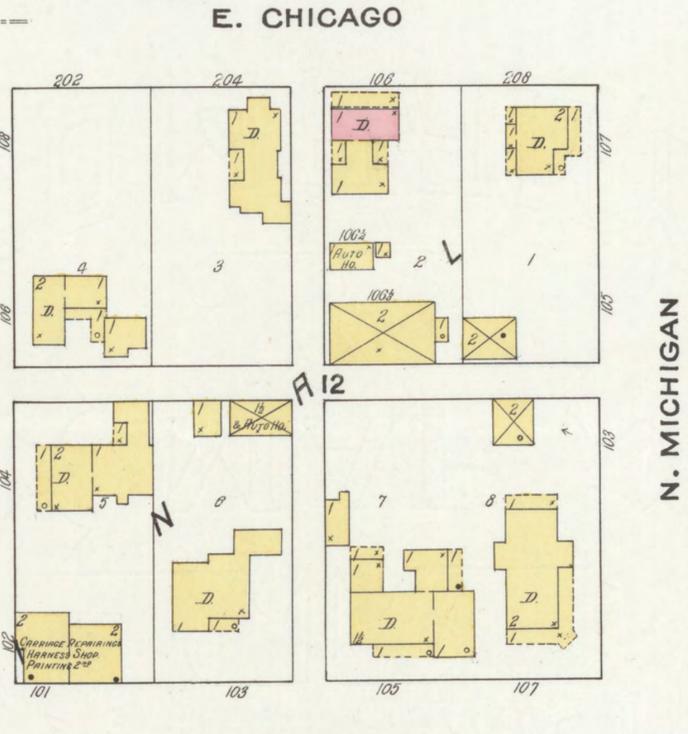
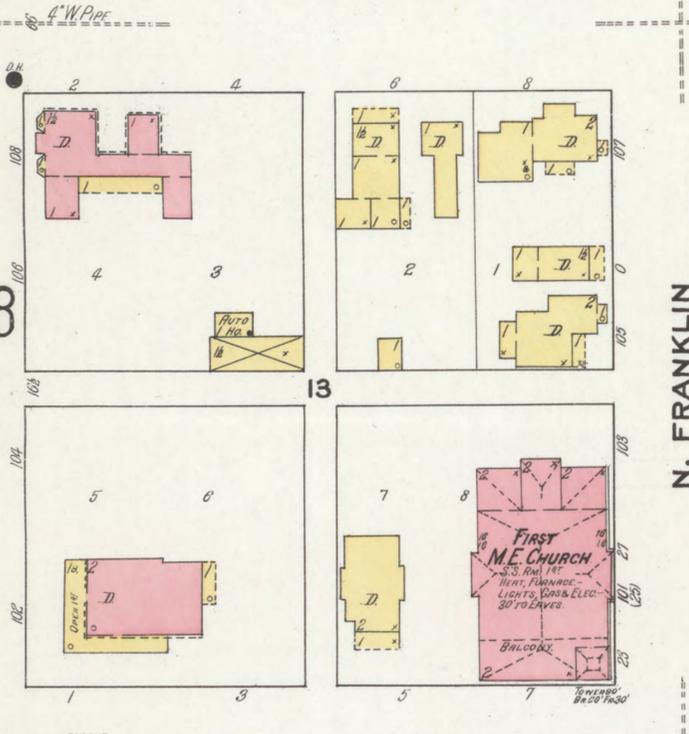
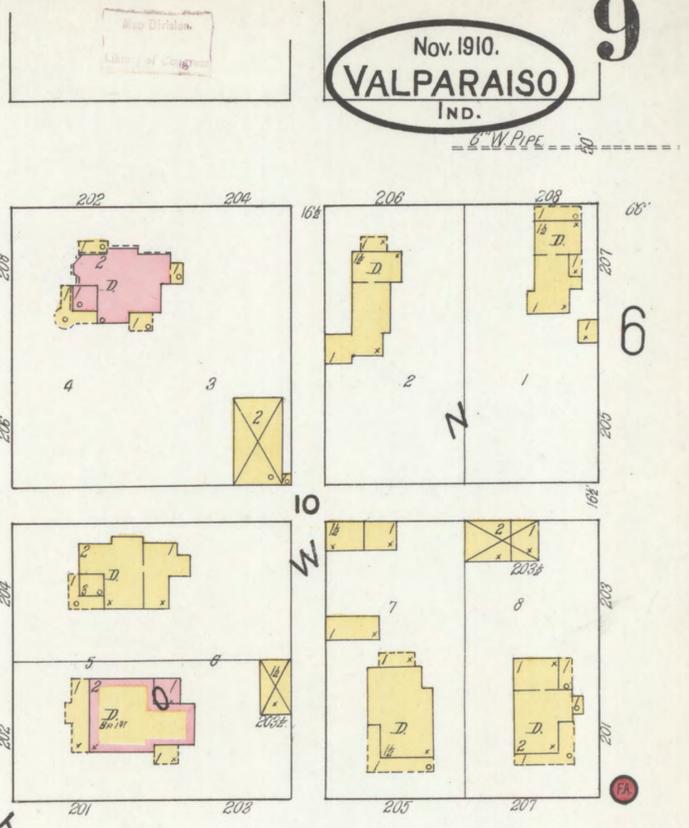
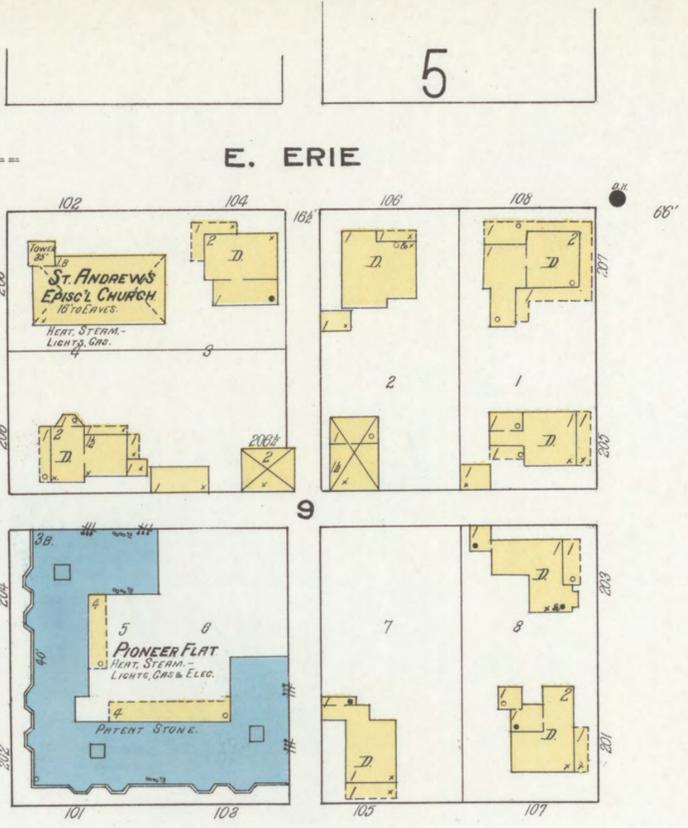
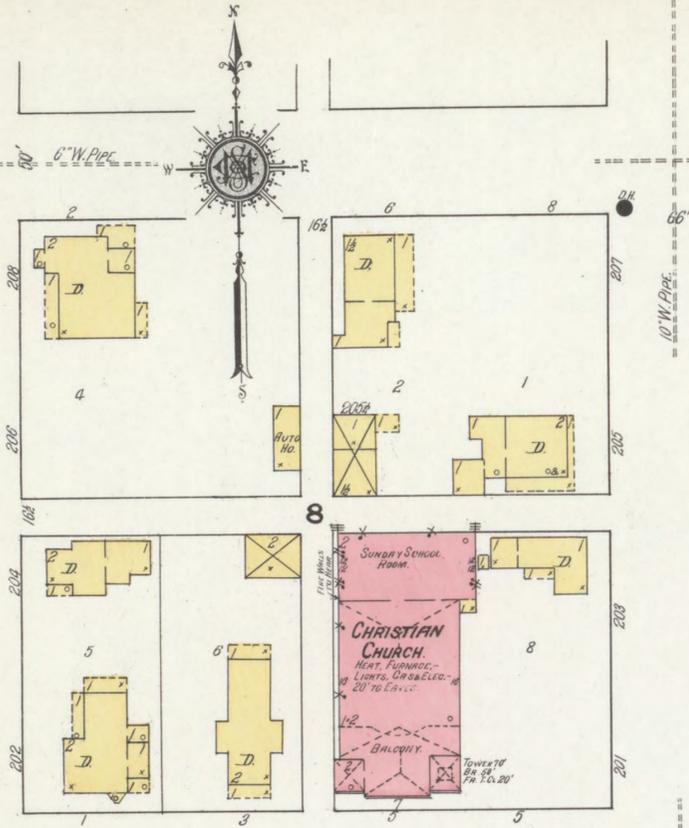
N. LAFAYETTE

N. WASHINGTON

18

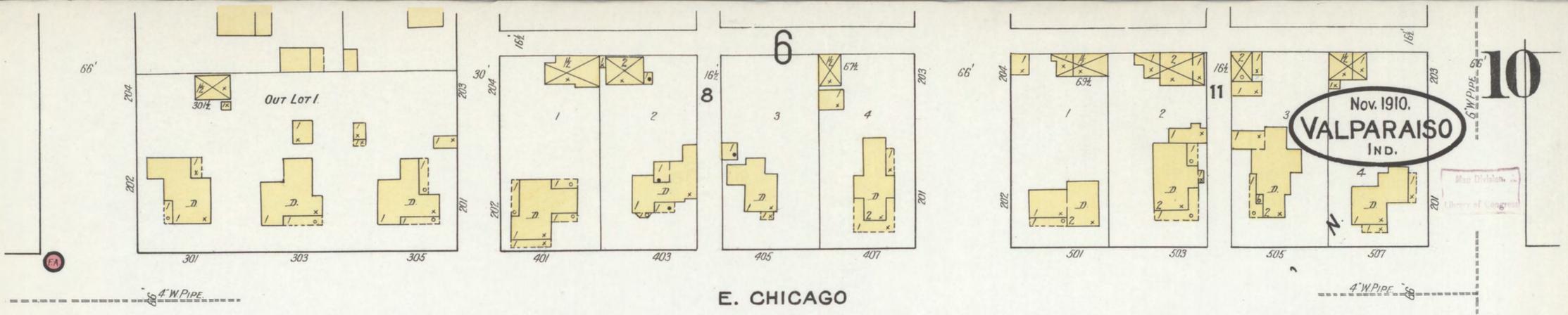
12

Scale of Feet.  
50 40 30 20 10 0 50 100 150

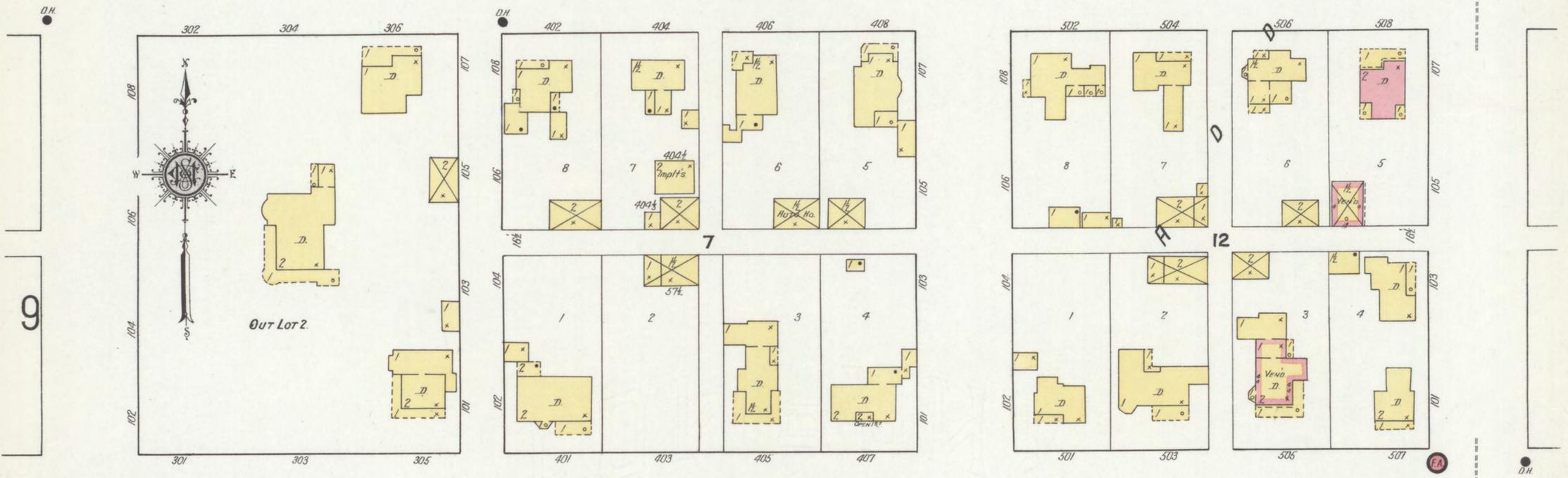


Nov. 1910.  
VALPARAISO  
IND.

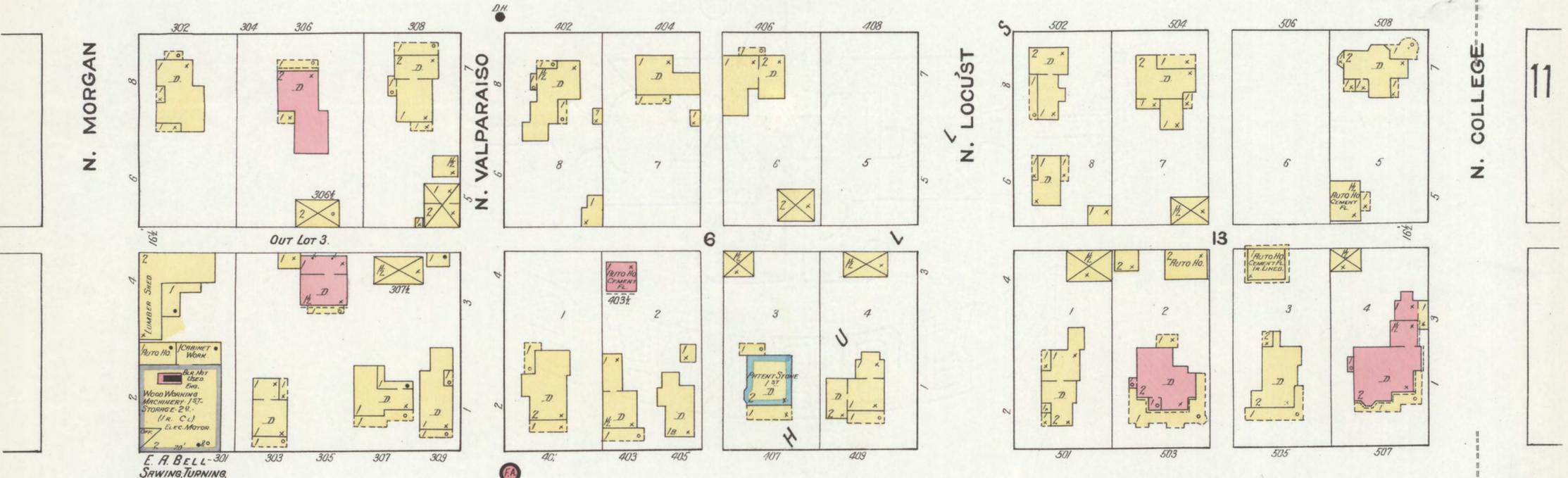
Map Division  
Library of Congress



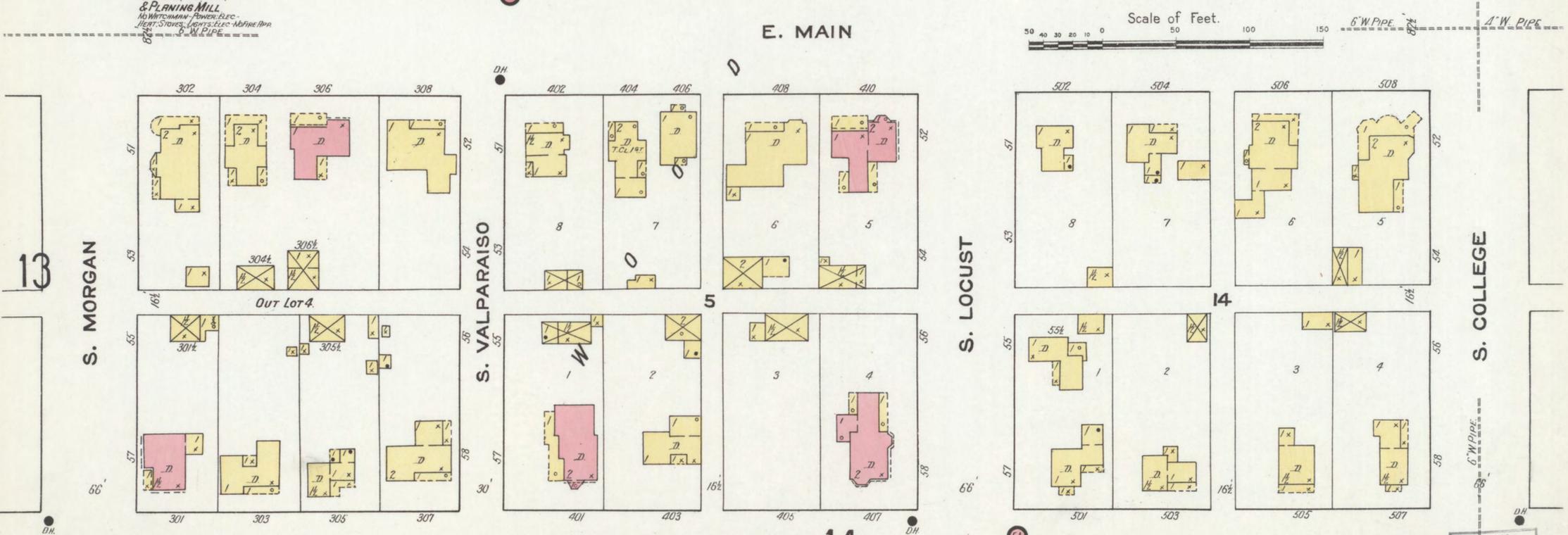

E. CHICAGO



E. JEFFERSON



E. MAIN



E. INDIANA AV. (E. MECHANIC) 14

Map Division  
Library of Congress

N. MORGAN

N. VALPARAISO

N. LOCUST

N. COLLEGE

S. MORGAN

S. VALPARAISO

S. LOCUST

S. COLLEGE

9

11

13

14



O.L.6

O.L.7

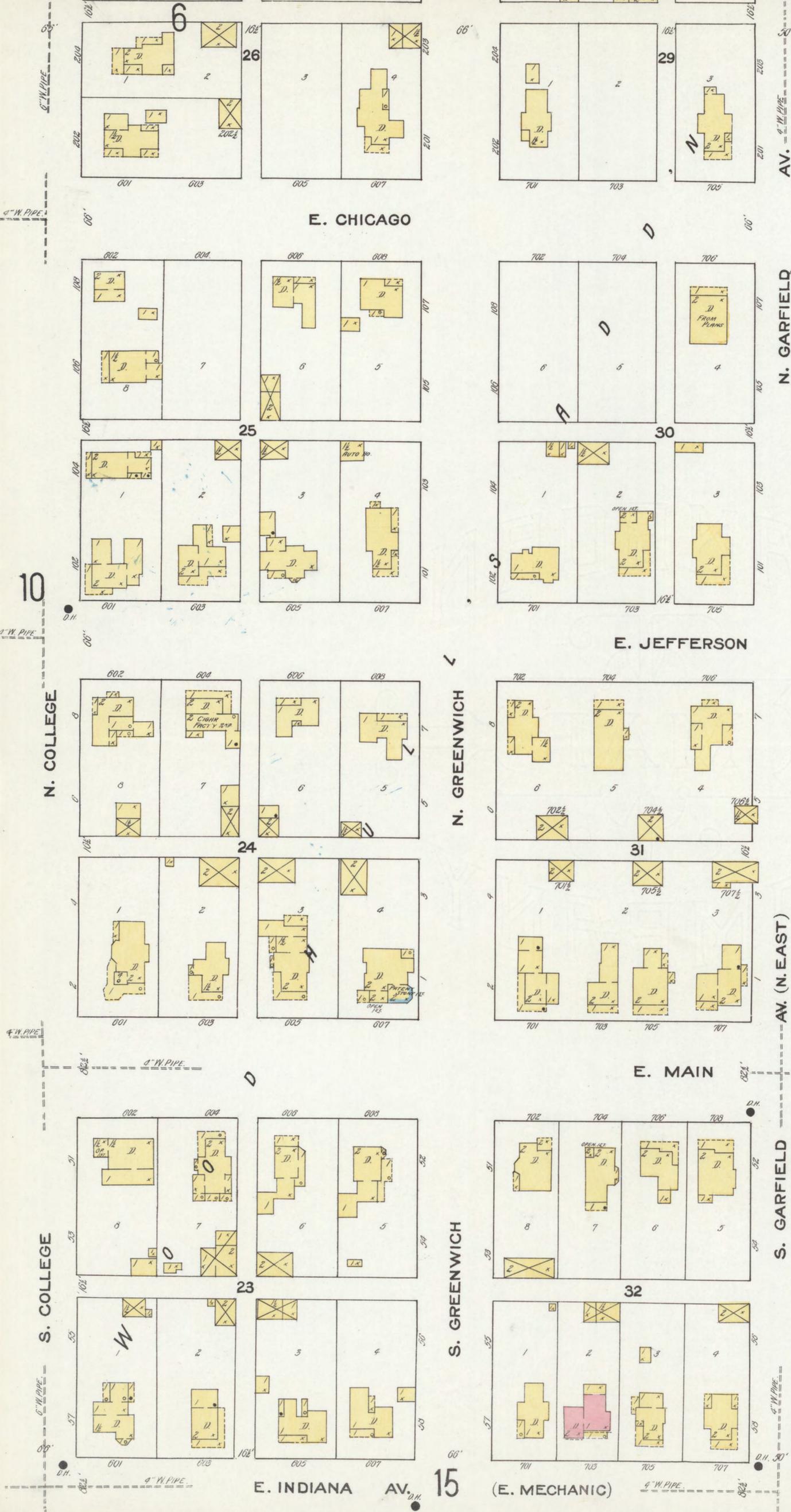
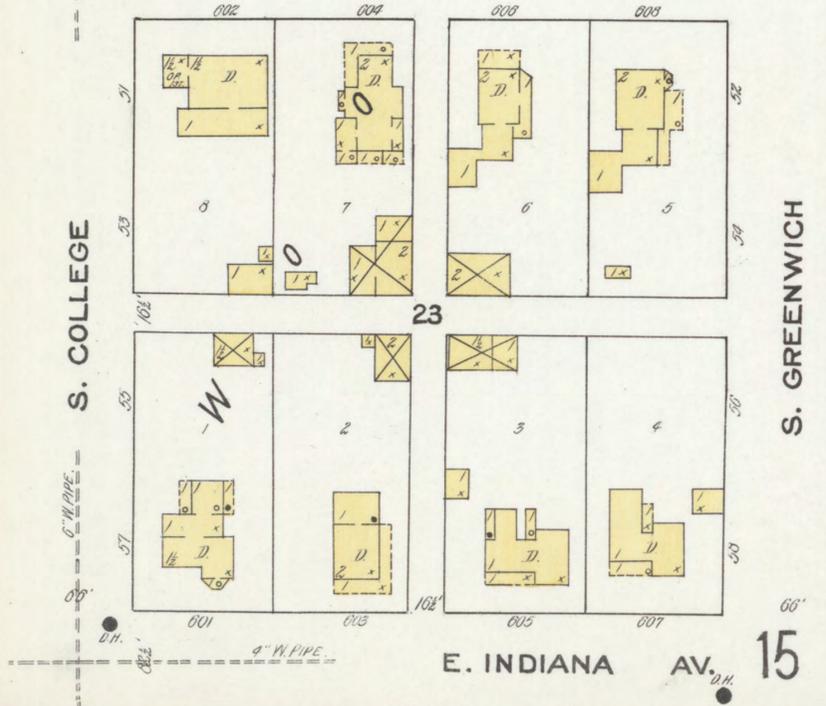
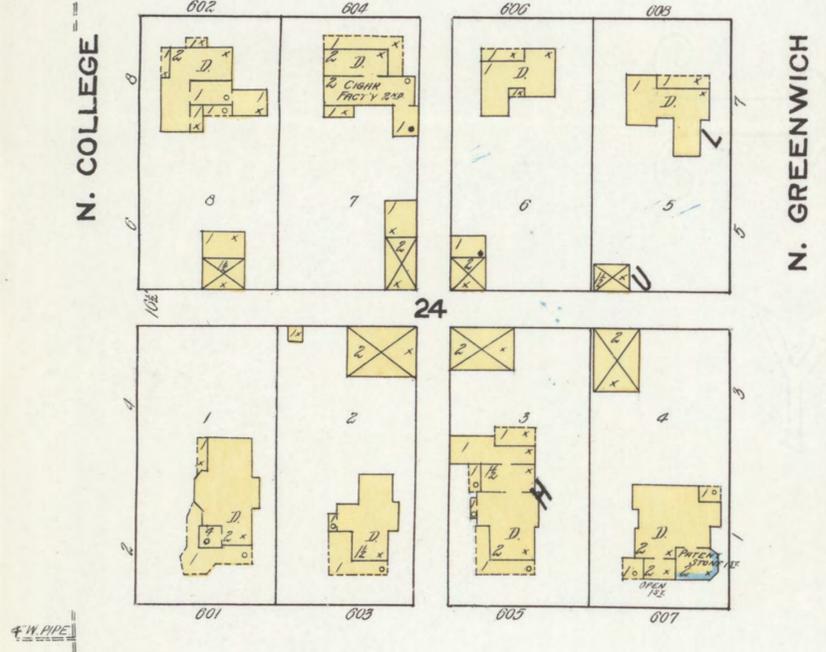
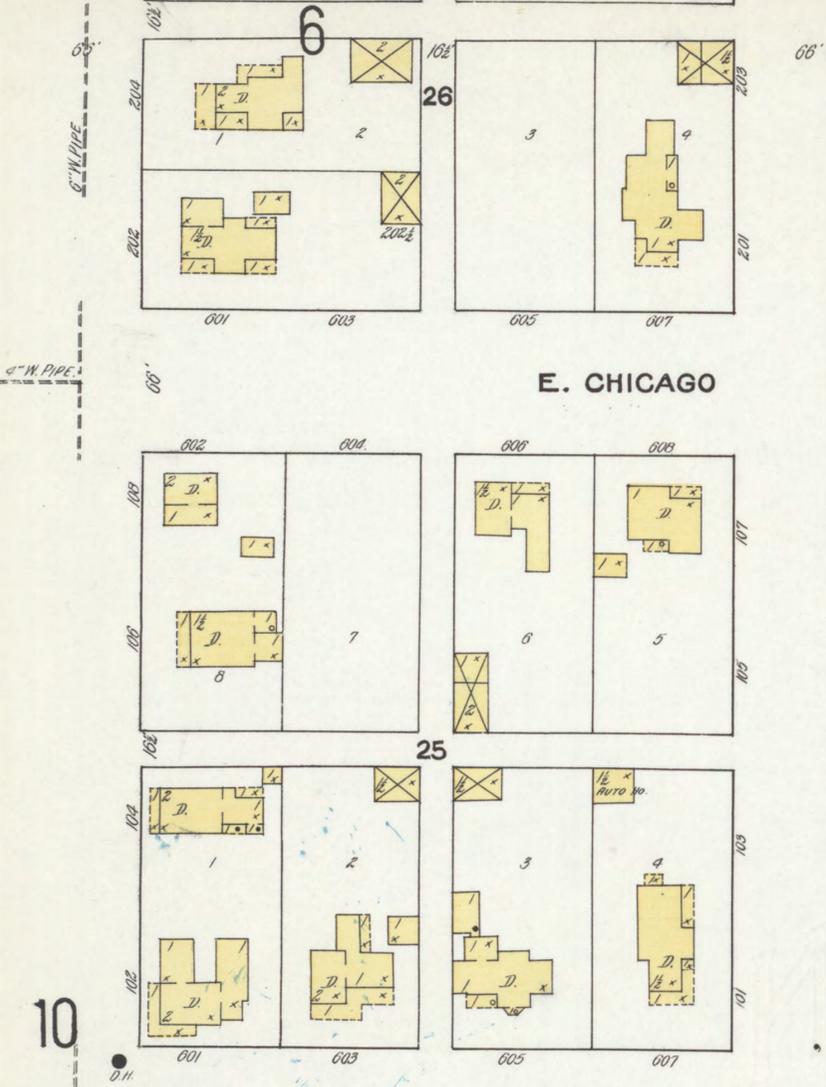
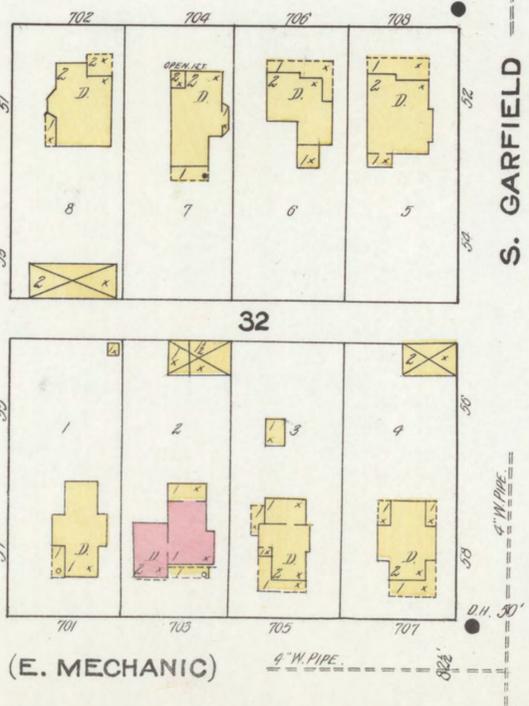
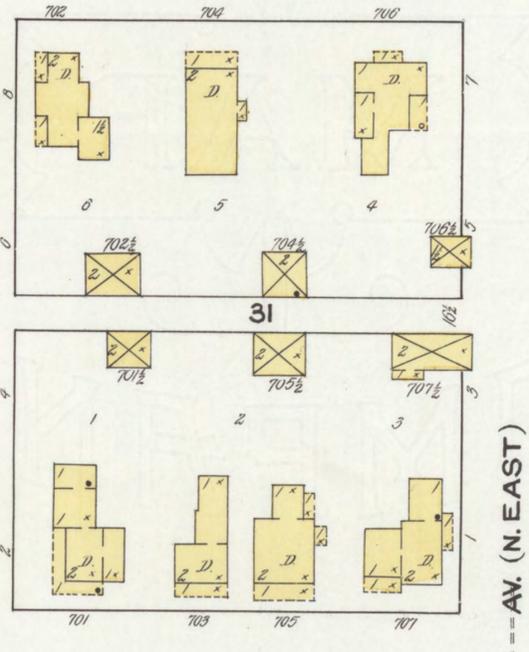
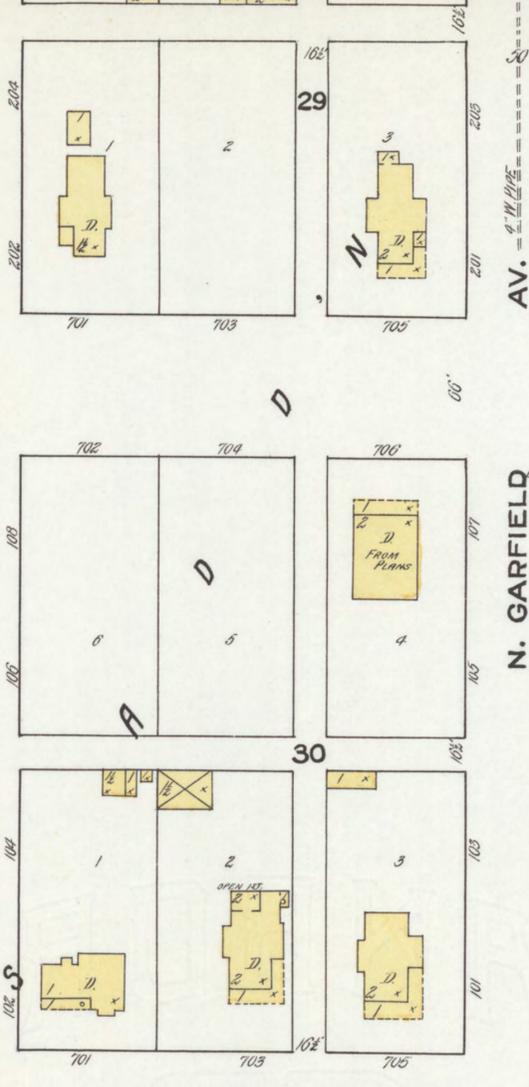
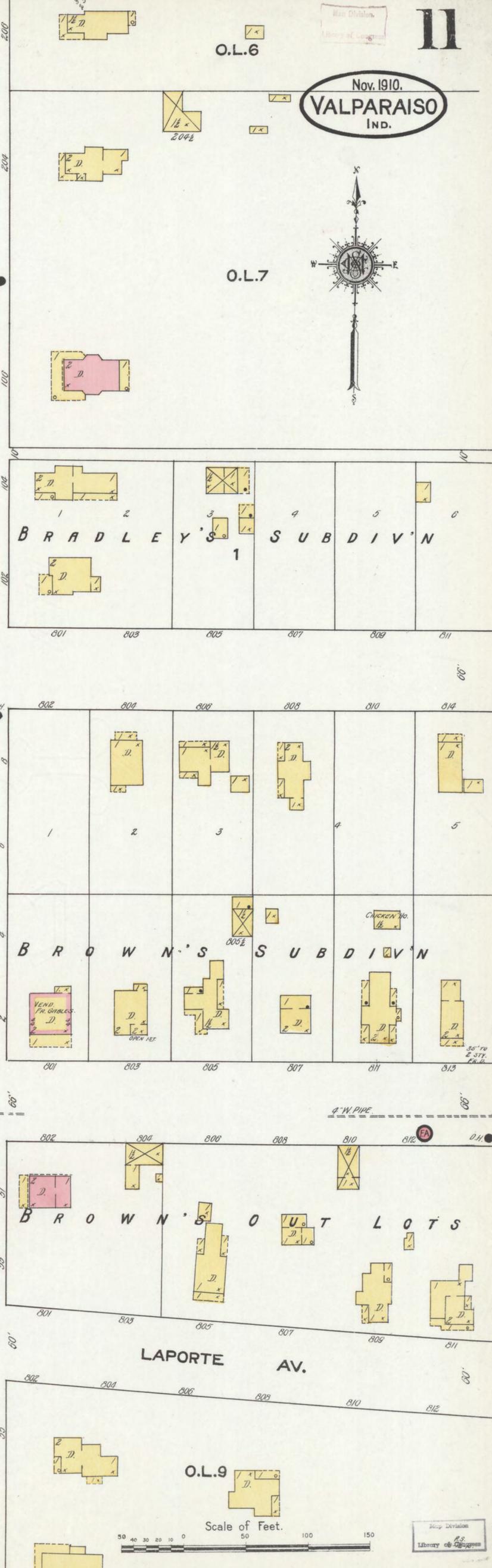

**BRADLEY'S SUBDIV'N**

**BROWN'S SUBDIV'N**

**BROWN'S OUT LOTS**

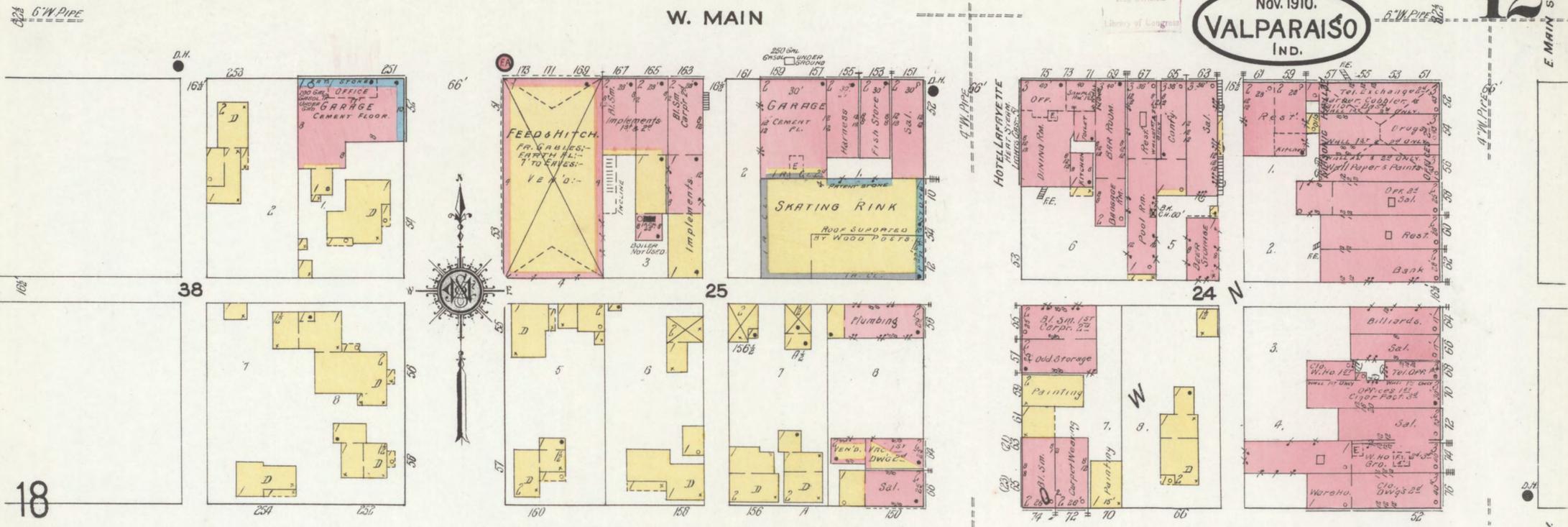
O.L.9

Scale of Feet.



Nov. 1910.  
**VALPARAISO**  
IND.

W. MAIN

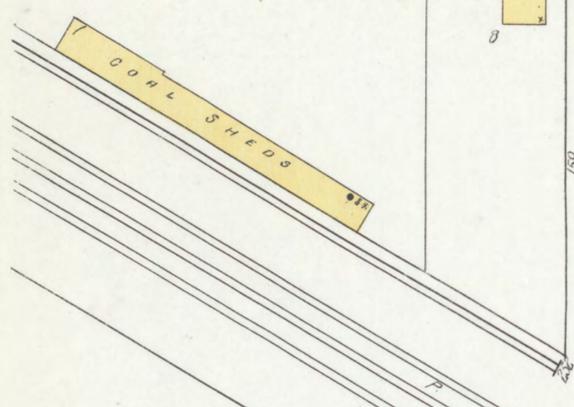
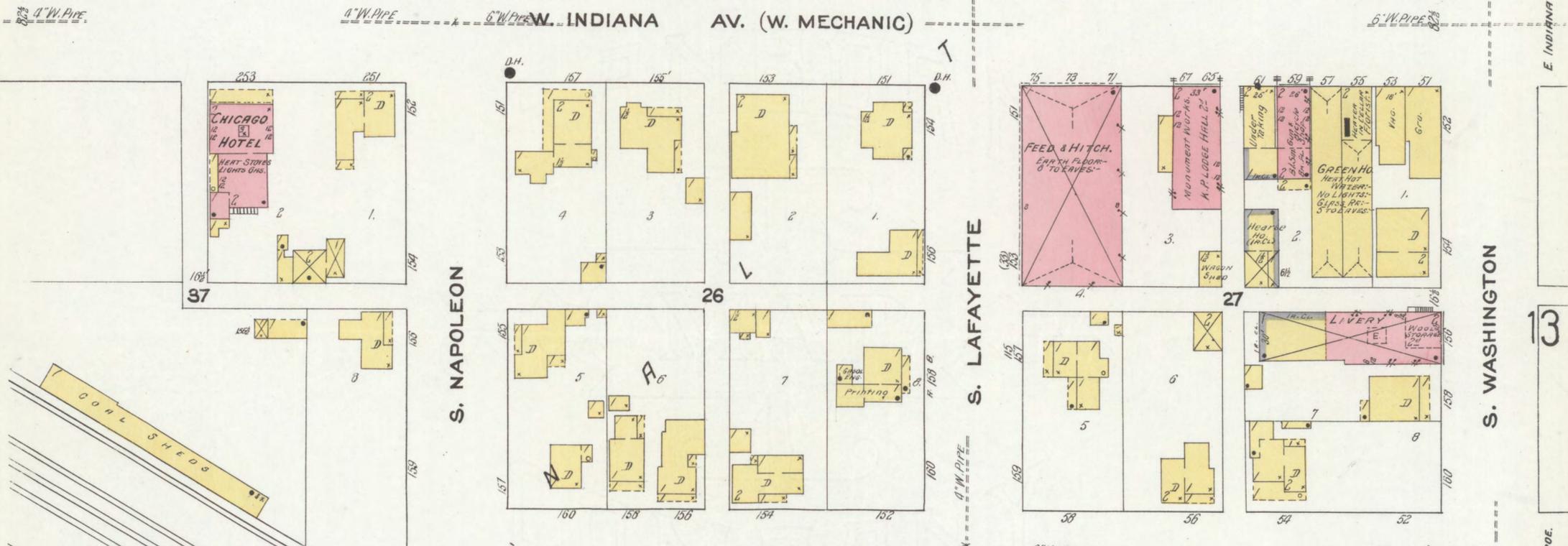


18

38

25


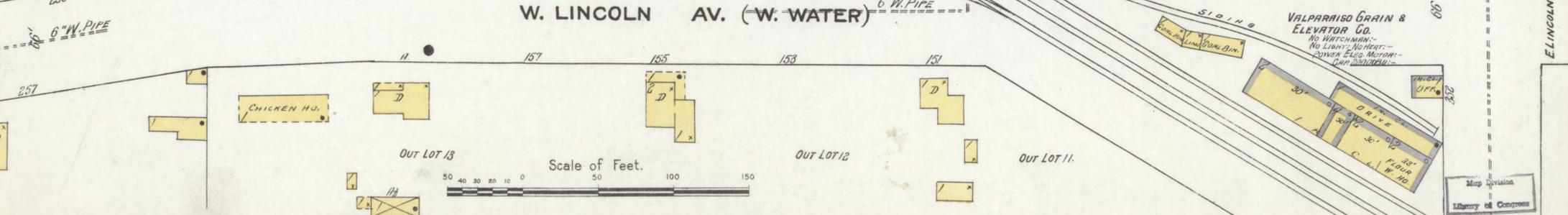
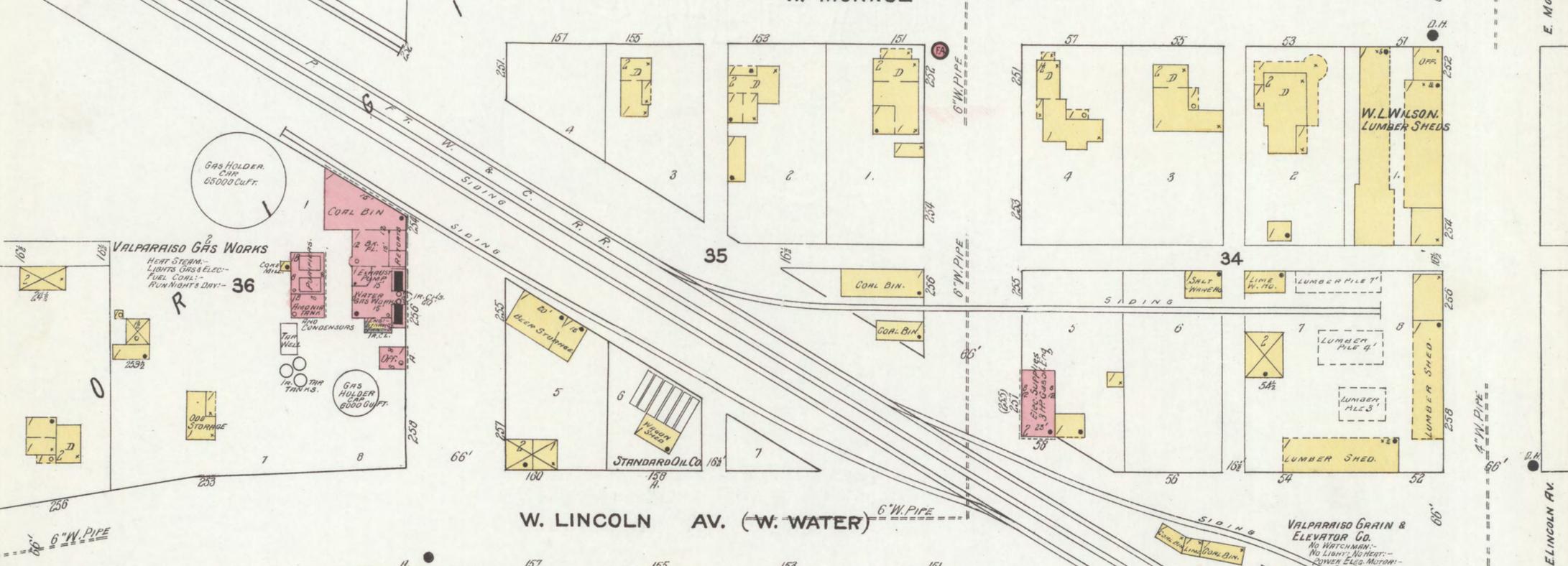
24



37

26

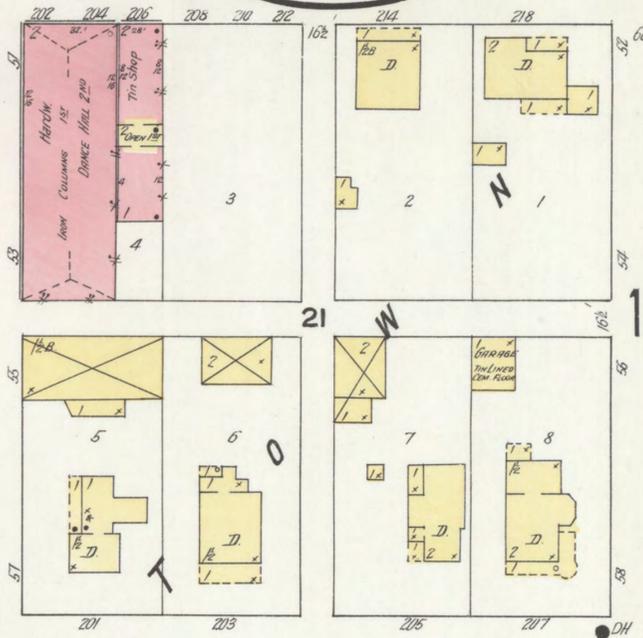
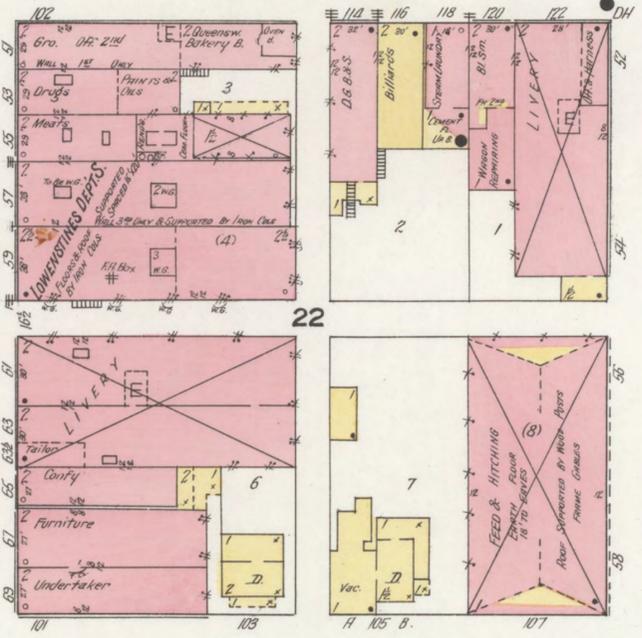
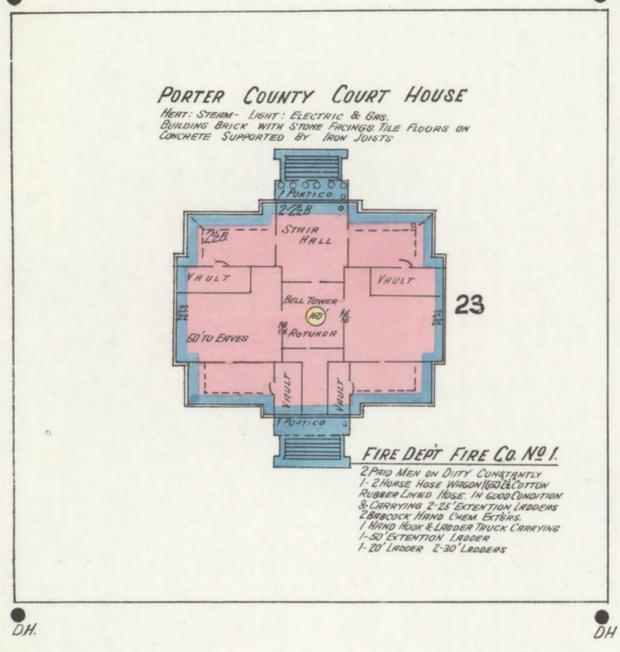
27



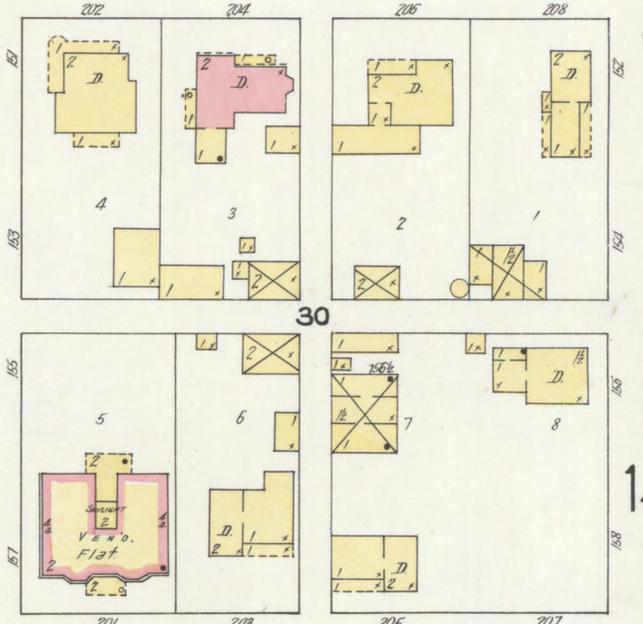
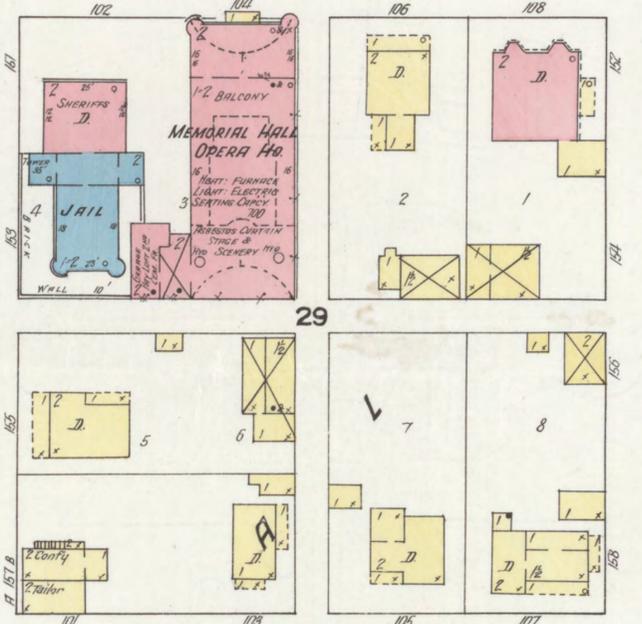
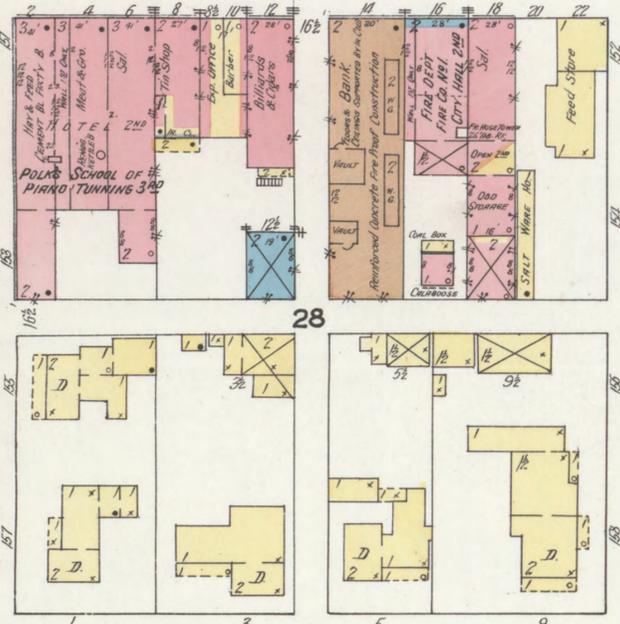
Scale of Feet.  
0 50 100 150

Nov. 1910. VALPARAISO IND.

E. MAIN



E. INDIANA AV. (E. MECHANIC)



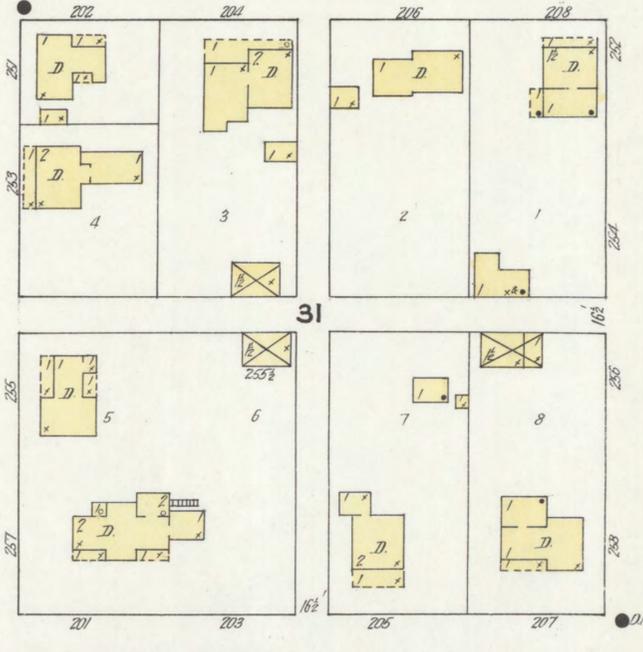
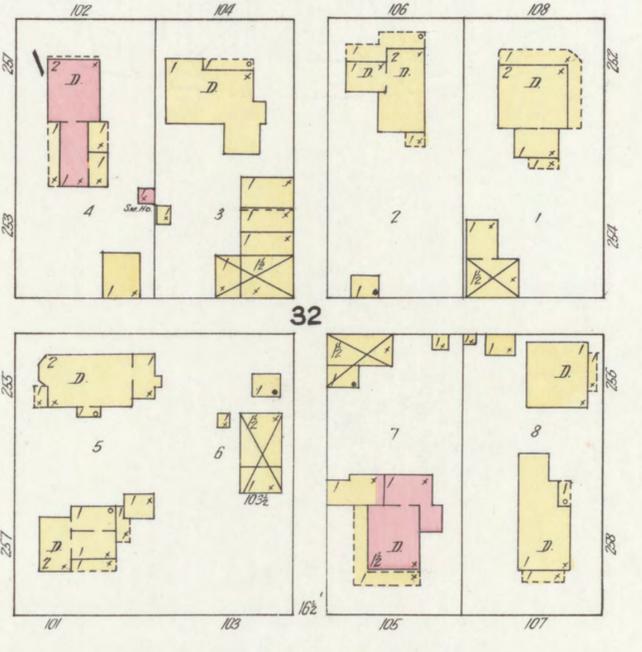
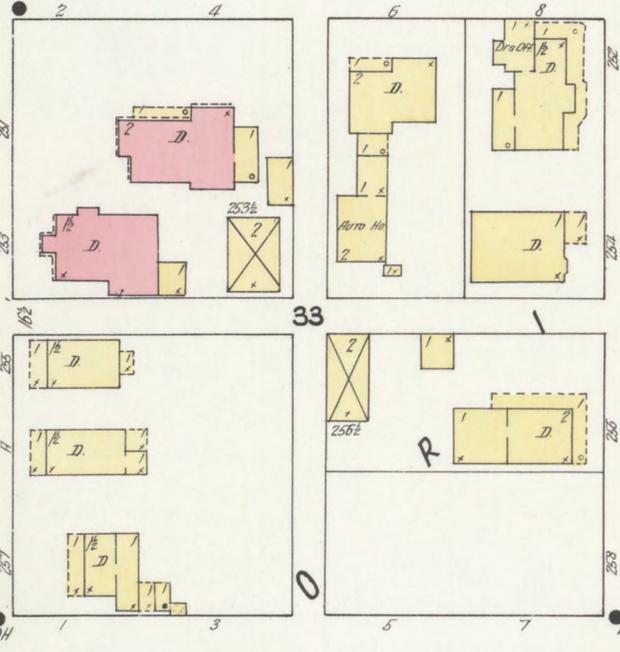
S. WASHINGTON 12

S. FRANKLIN 6

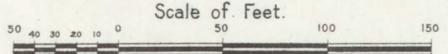
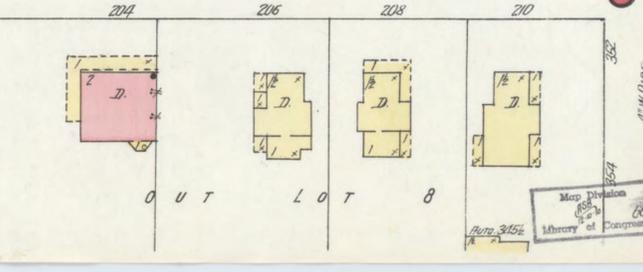
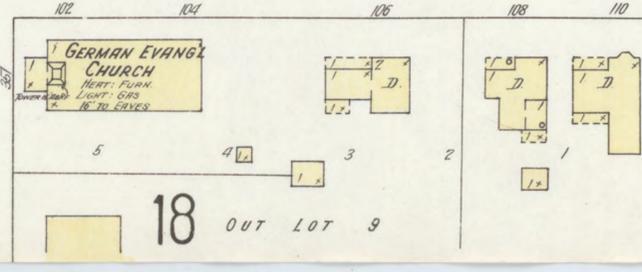
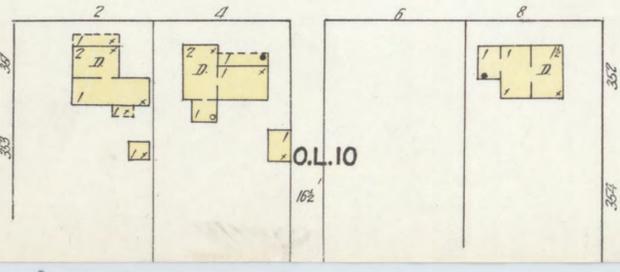
S. MICHIGAN

S. MORGAN 14

E. MONROE



E. LINCOLN AV. (E. WATER)



GERMAN EVANG. CHURCH

18 OUT LOT 9

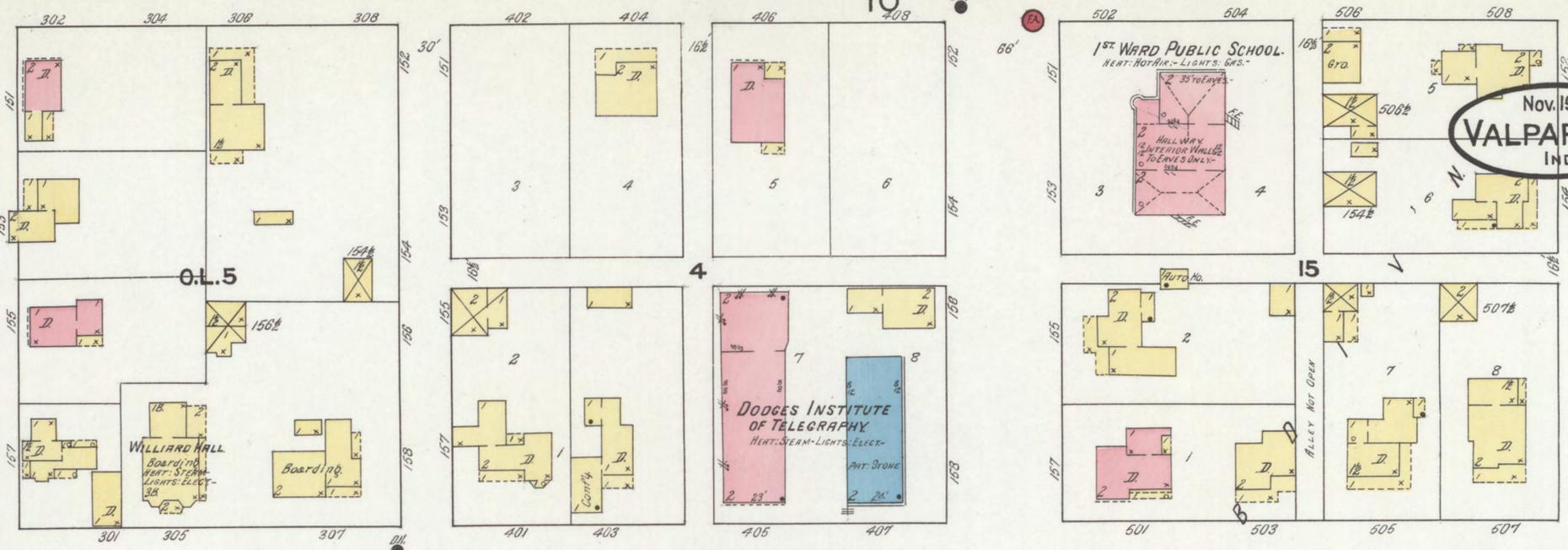
Map Division Library of Congress

E. INDIANA 10 AV.

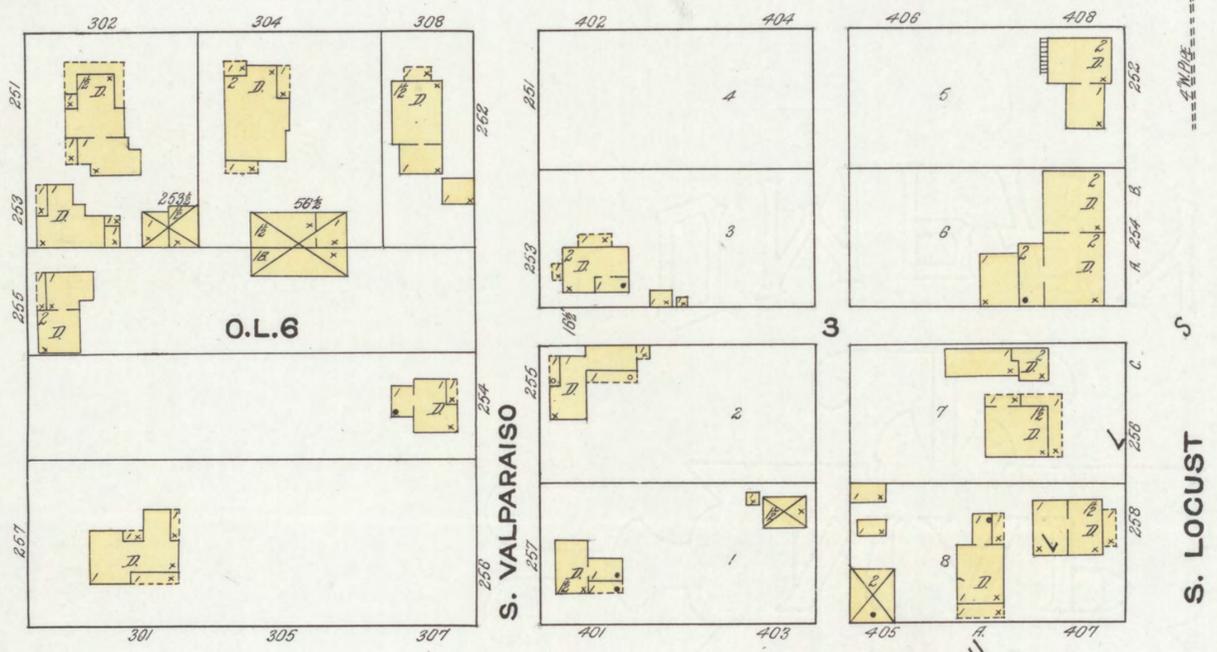
(E. MECHANIC)

14

Nov. 1910.  
**VALPARAISO**  
IND.

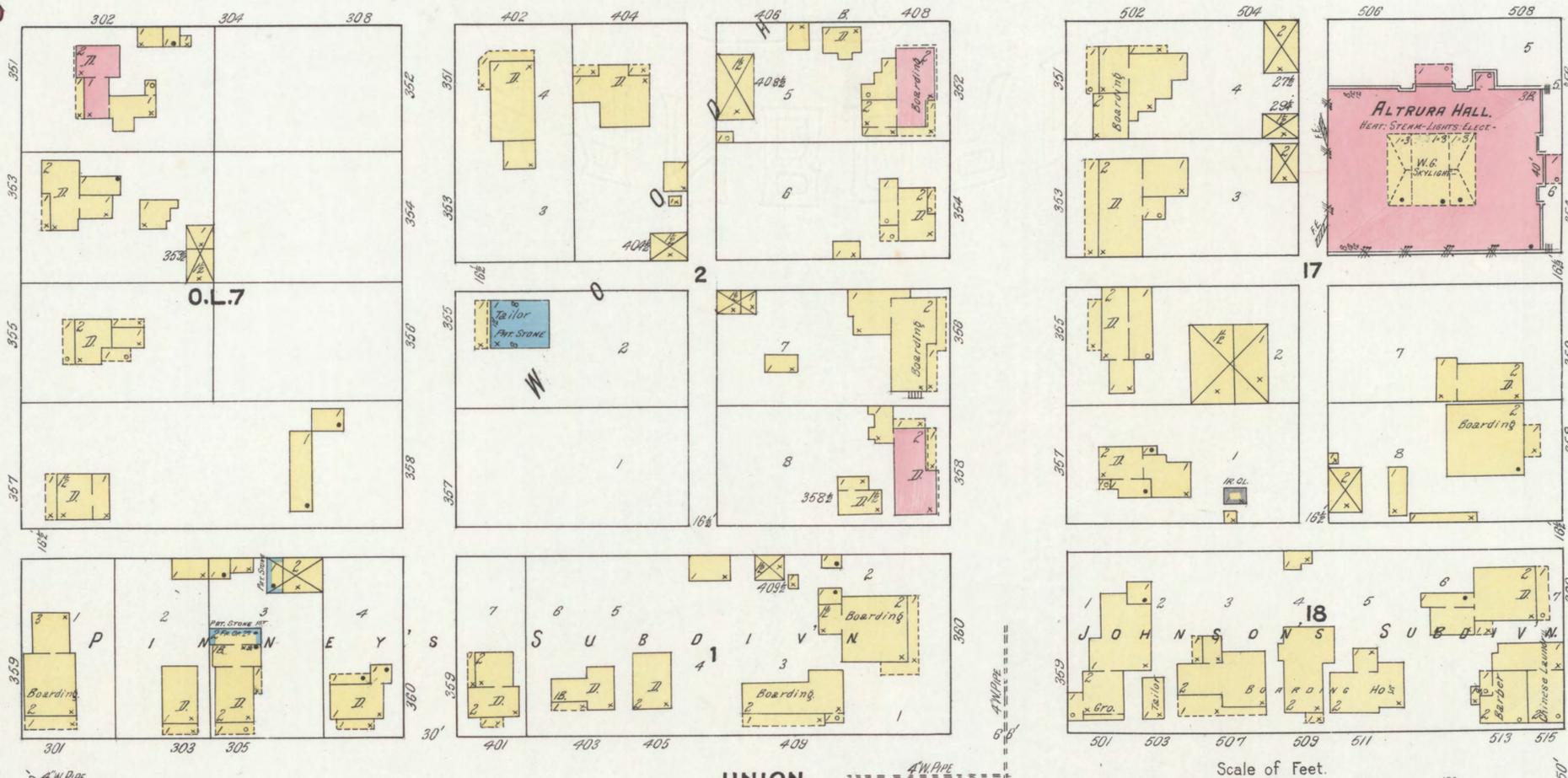


E. MONROE



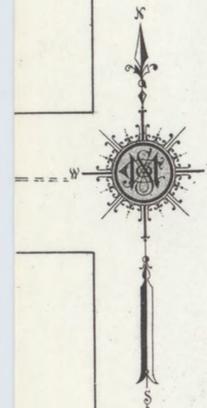
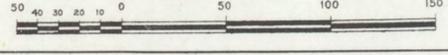
E. LINCOLN AV.

(E. WATER)



UNION

Scale of Feet.



13

S. MORGAN

S. VALPARAISO

S. LOCUST

S. COLLEGE

15

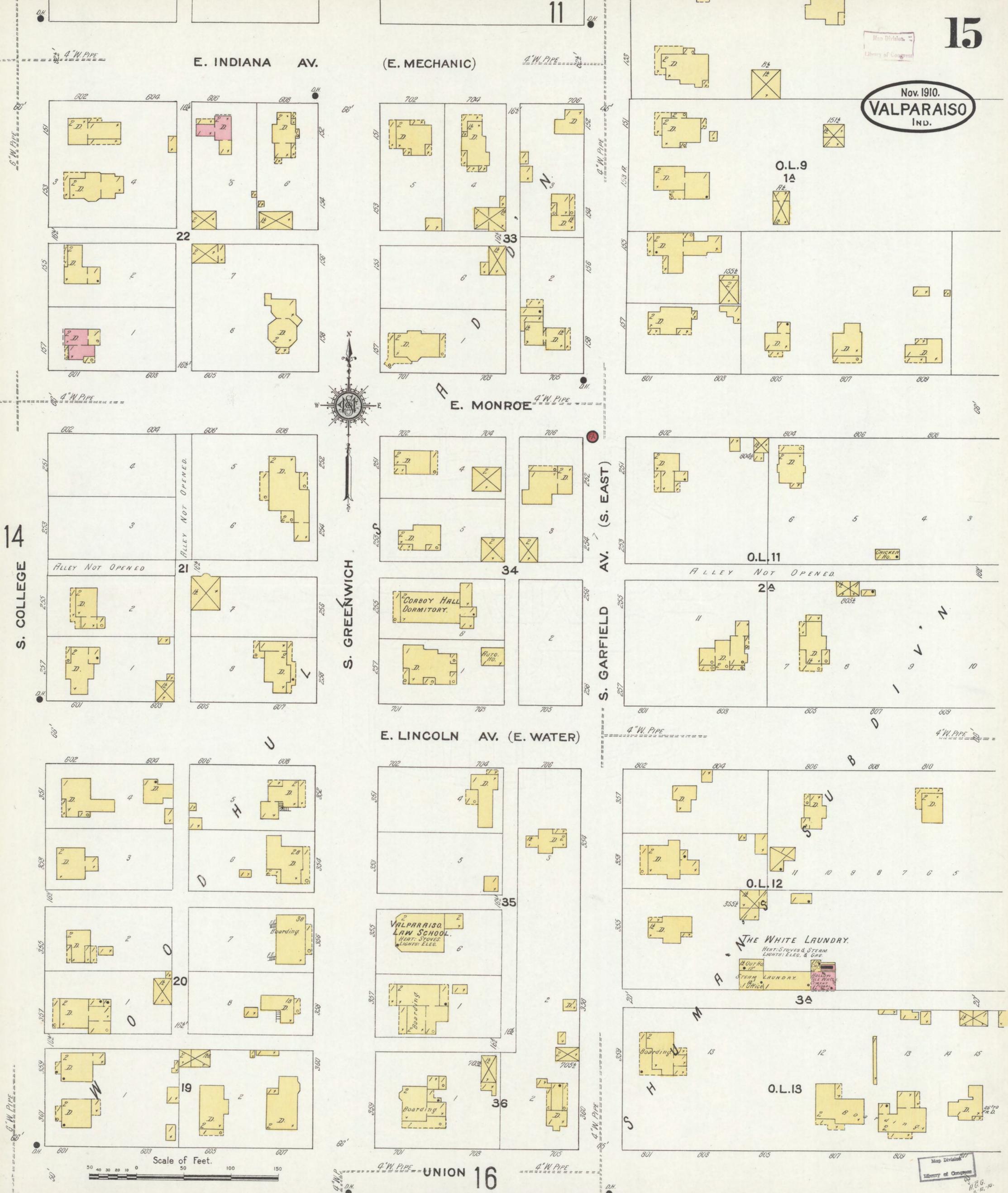
AXE AV.

18

16

Map Division  
Library of Congress

Nov. 1910.  
**VALPARAISO**  
IND.



14  
S. COLLEGE

E. INDIANA AV.

(E. MECHANIC)

E. MONROE

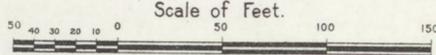
E. LINCOLN AV. (E. WATER)

S. GARFIELD AV. (S. EAST)

S. GREENWICH

UNION 16

Scale of Feet.



O.L.9  
1A

O.L.11

O.L.12

O.L.13

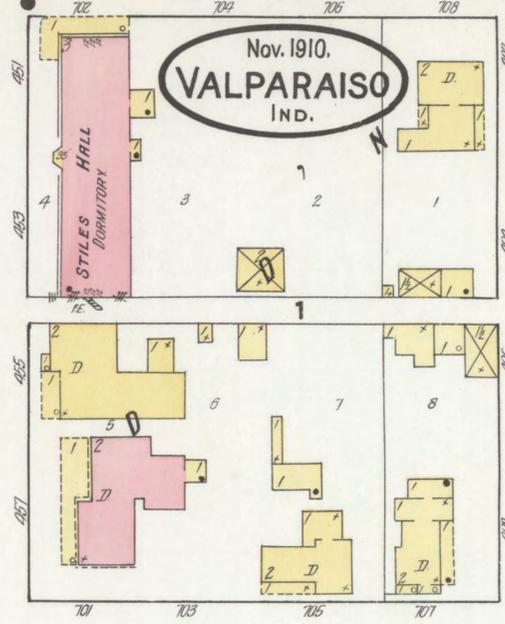
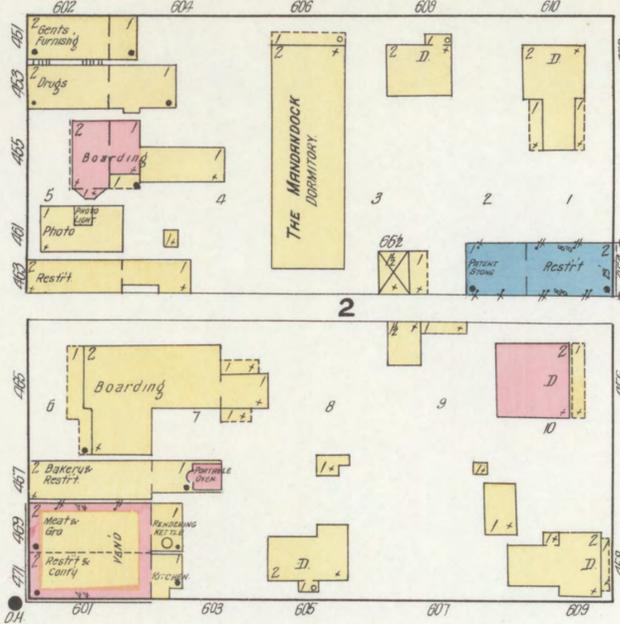
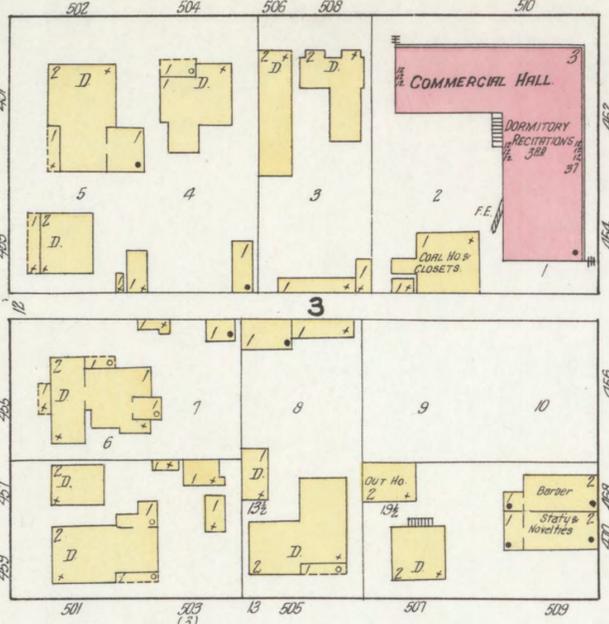
CORBOY HALL  
DORMITORY

VALPARAISO  
LAW SCHOOL.  
HEAT: STOVES & STEAM  
LIGHTS: ELEC. & GAS.

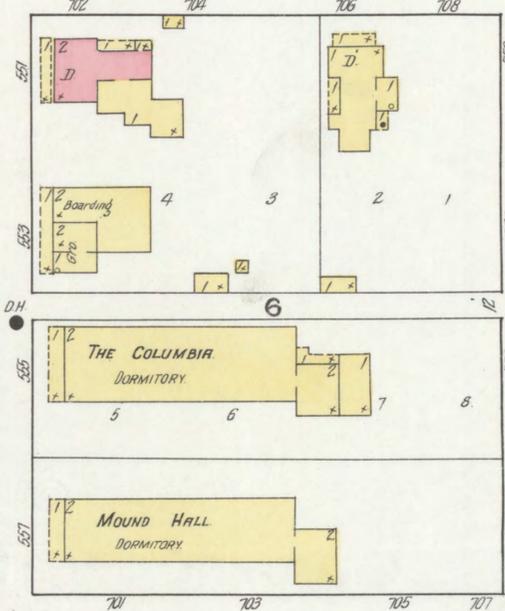
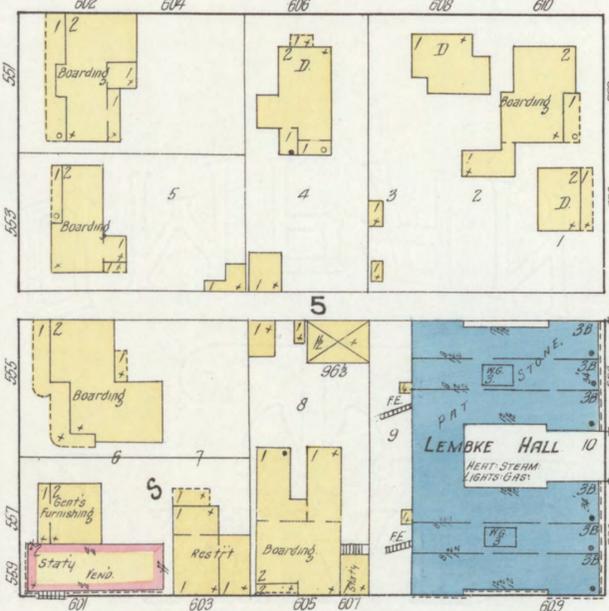
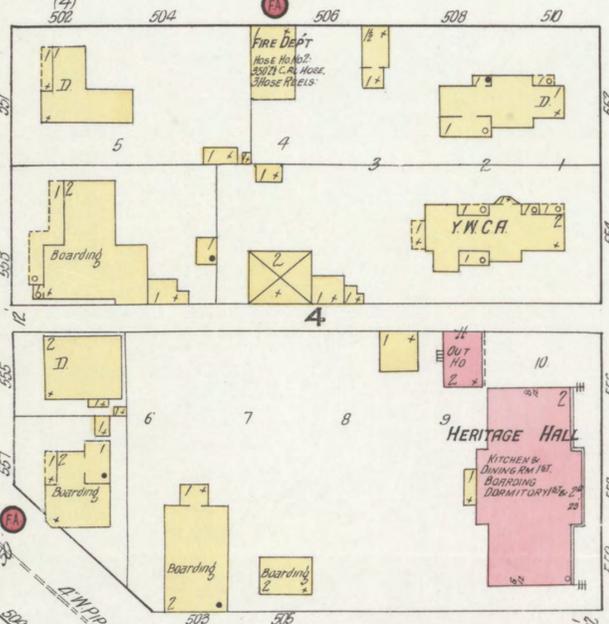
THE WHITE LAUNDRY.  
HEAT: STOVES & STEAM  
LIGHTS: ELEC. & GAS.

Map Division  
Library of Congress

A.C.G.  
10.



FREEMAN

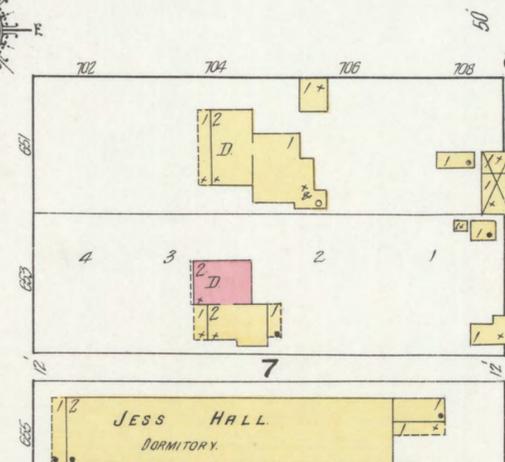
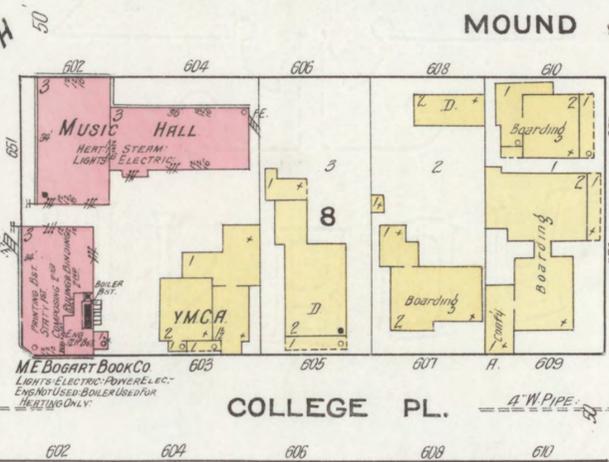
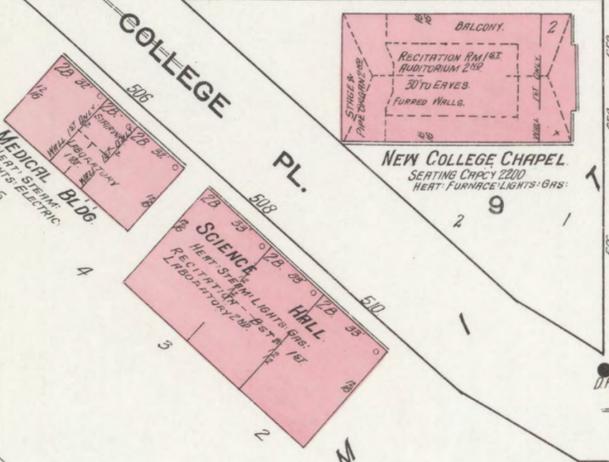


18 S. LOCUST

S. COLLEGE

S. GREENWICH

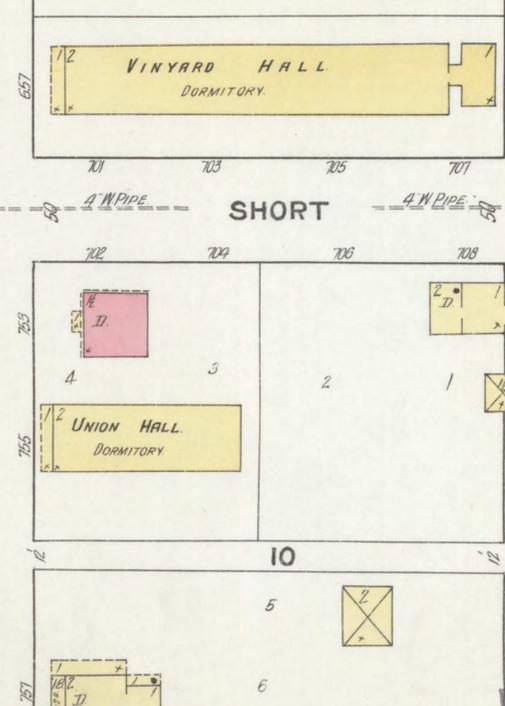
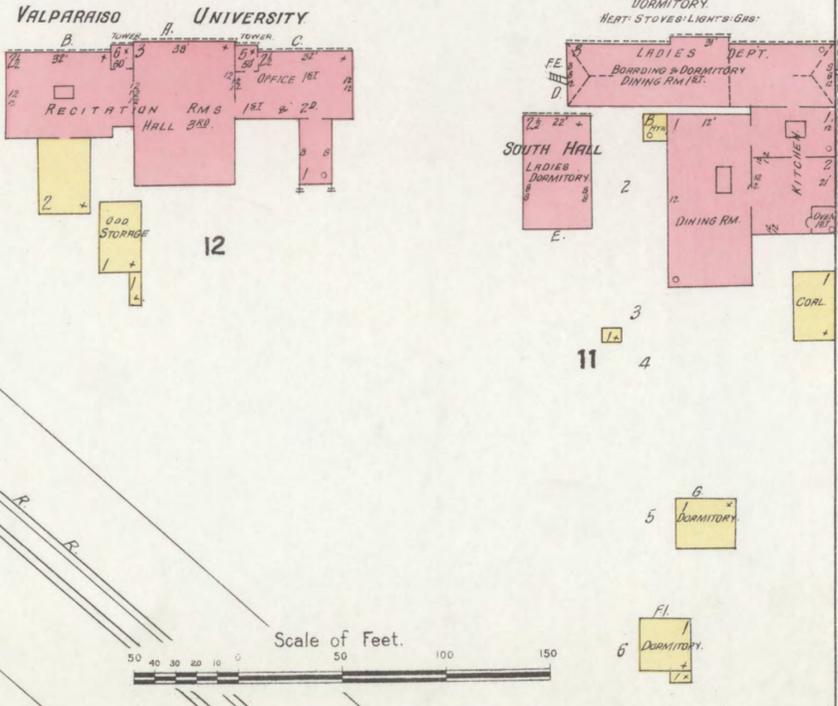
S. GARFIELD AV. (S. EAST)



MOUND

COLLEGE PL.

SHORT

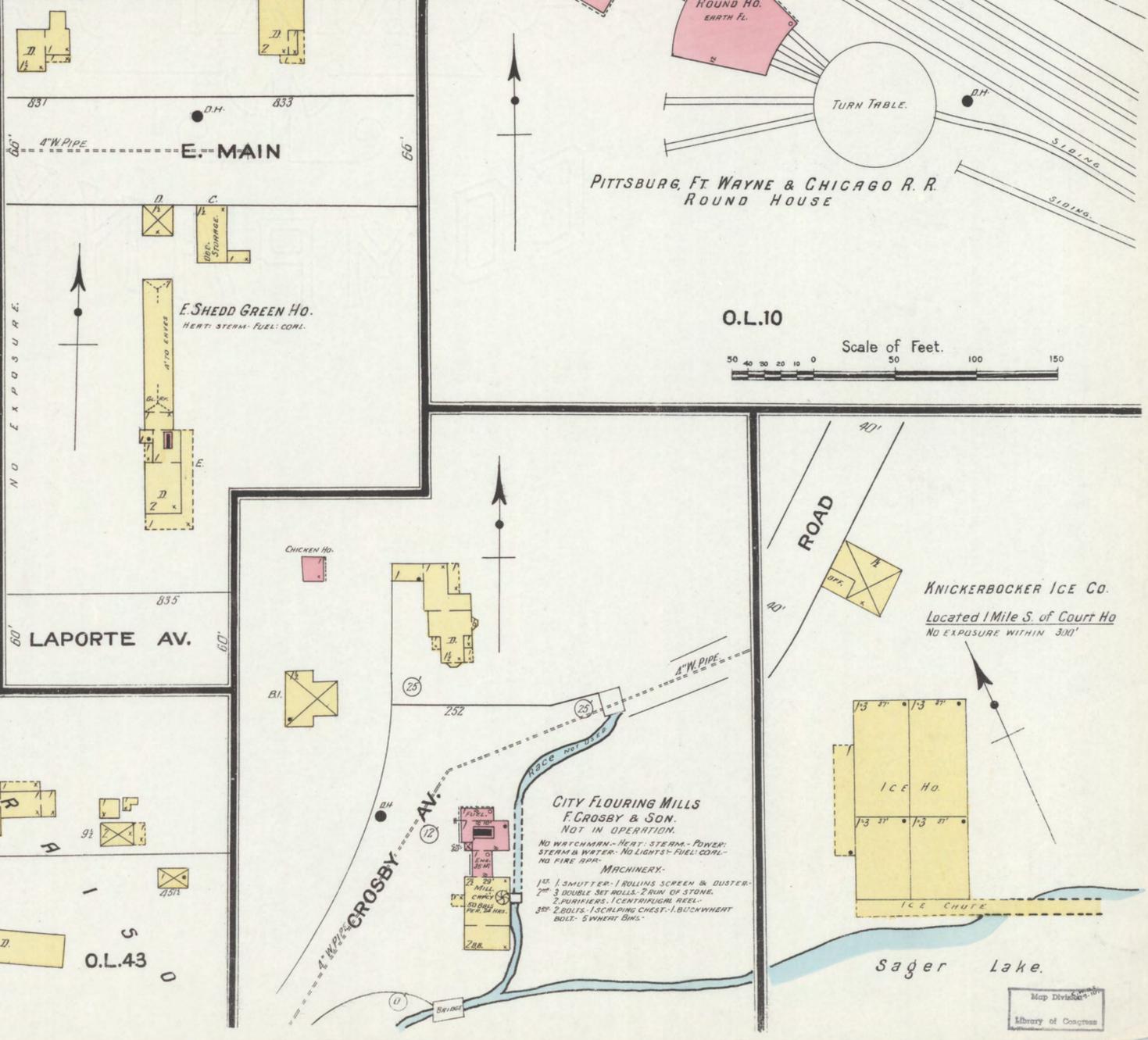
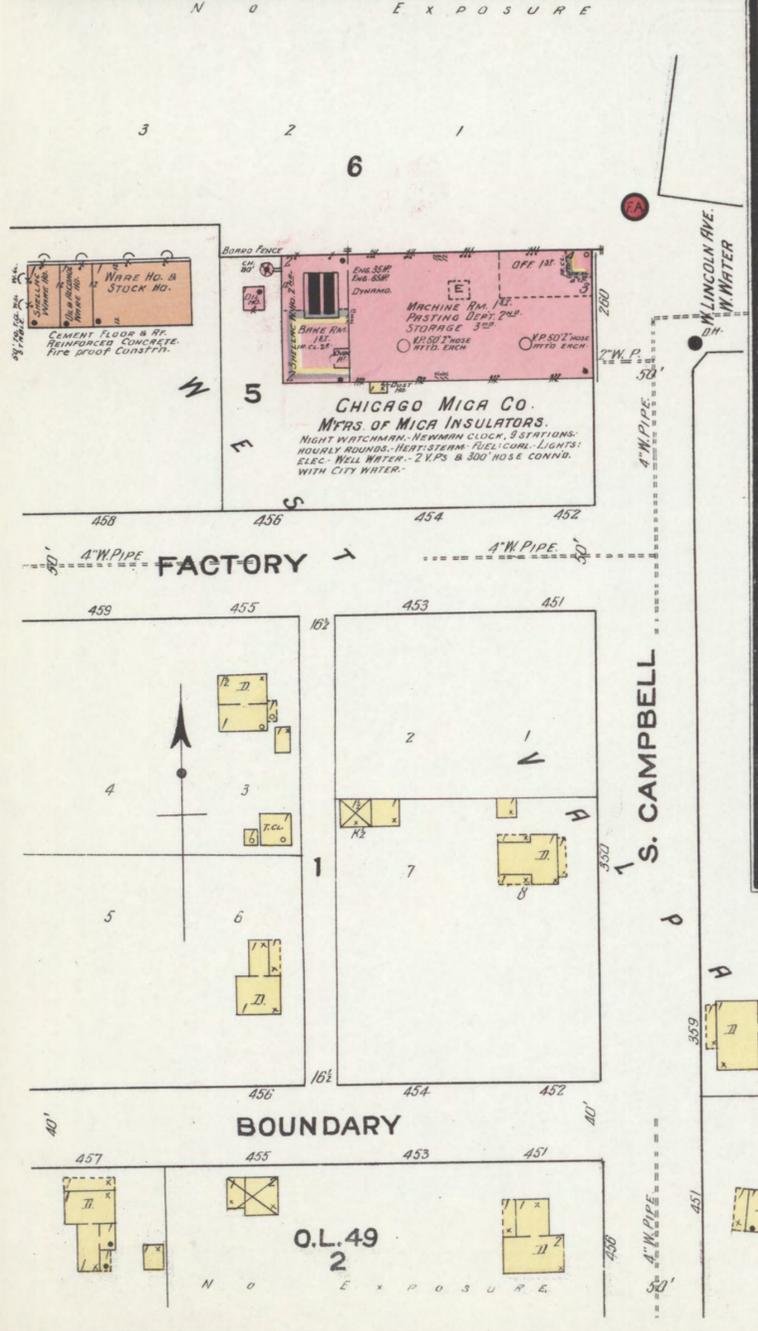
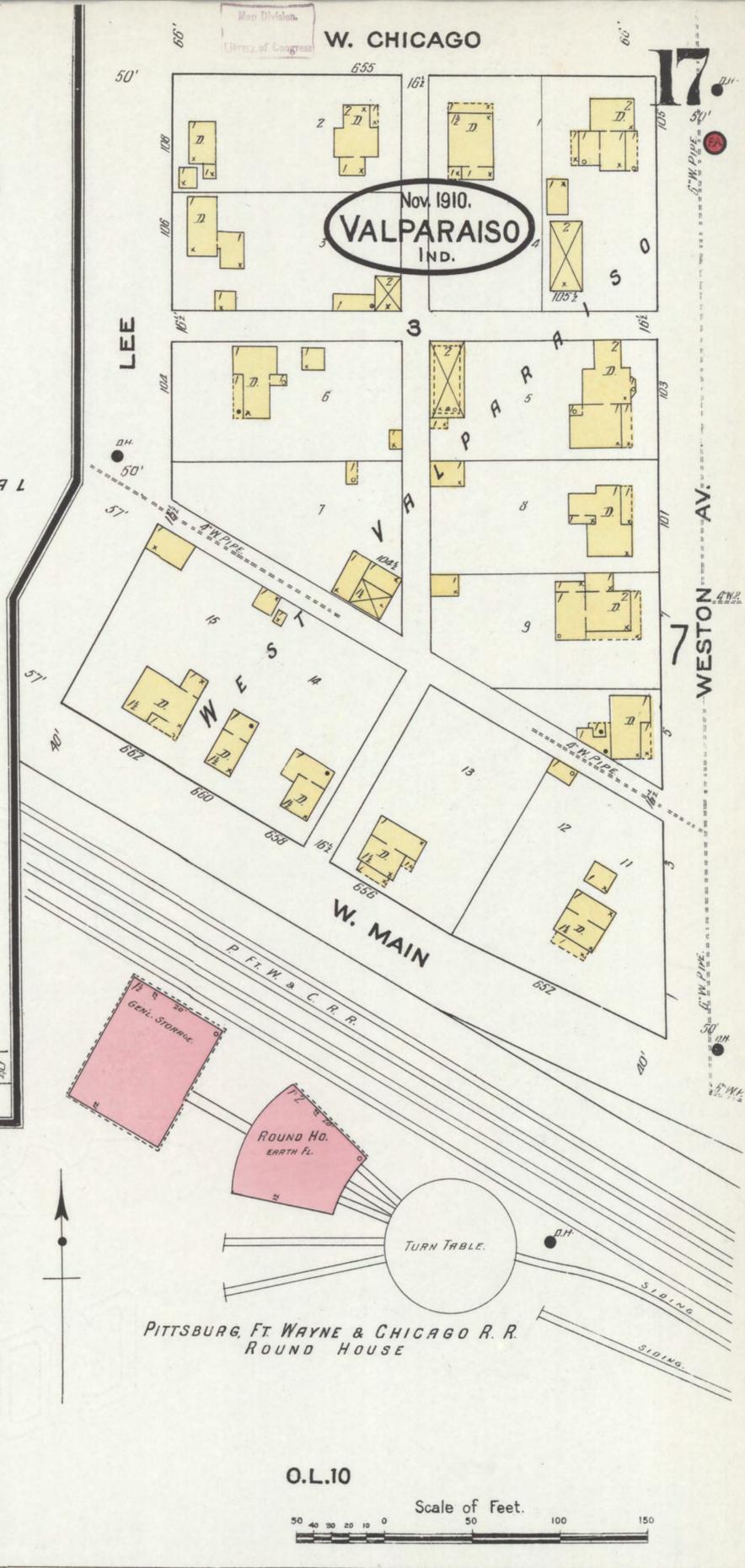
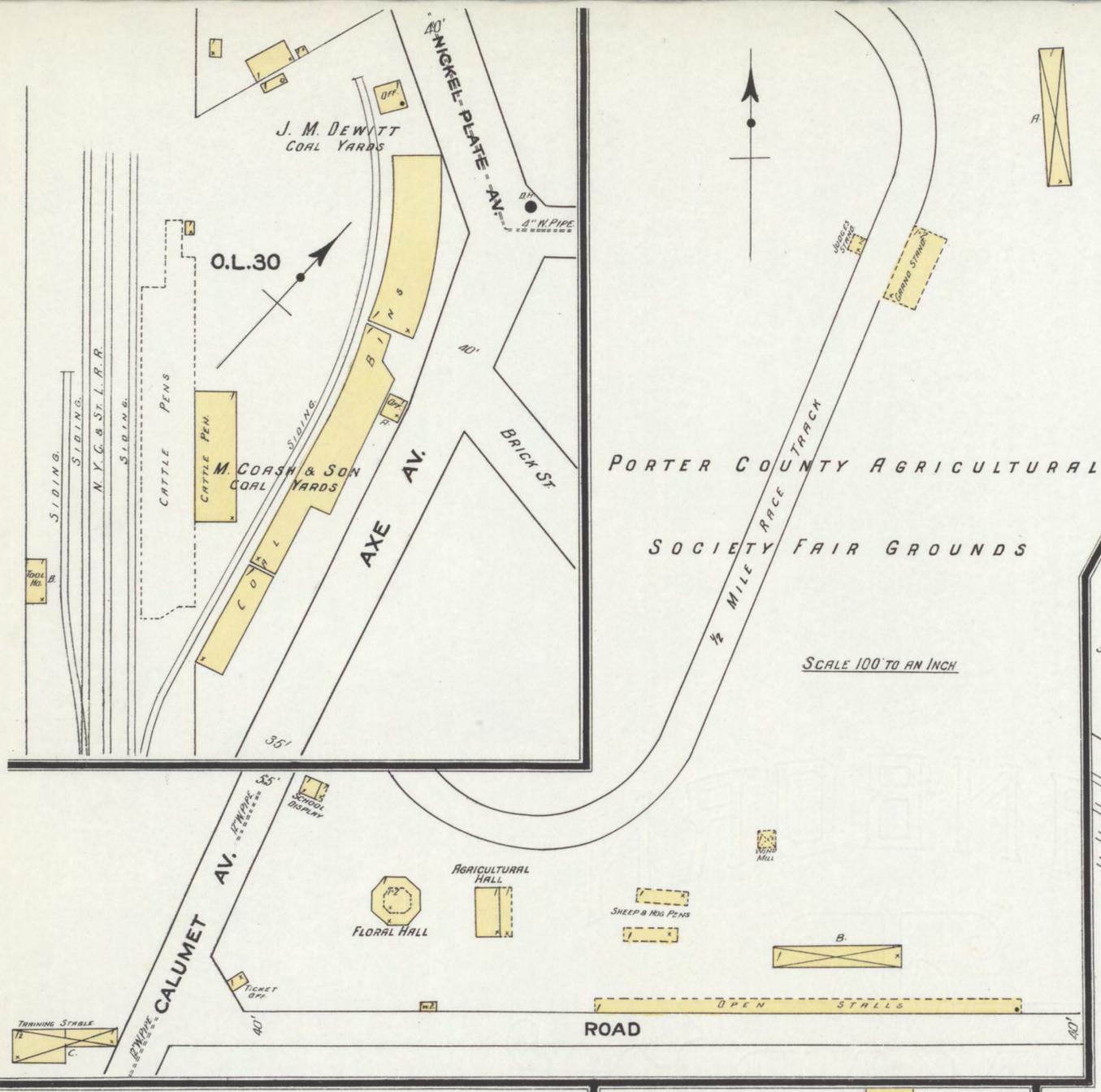


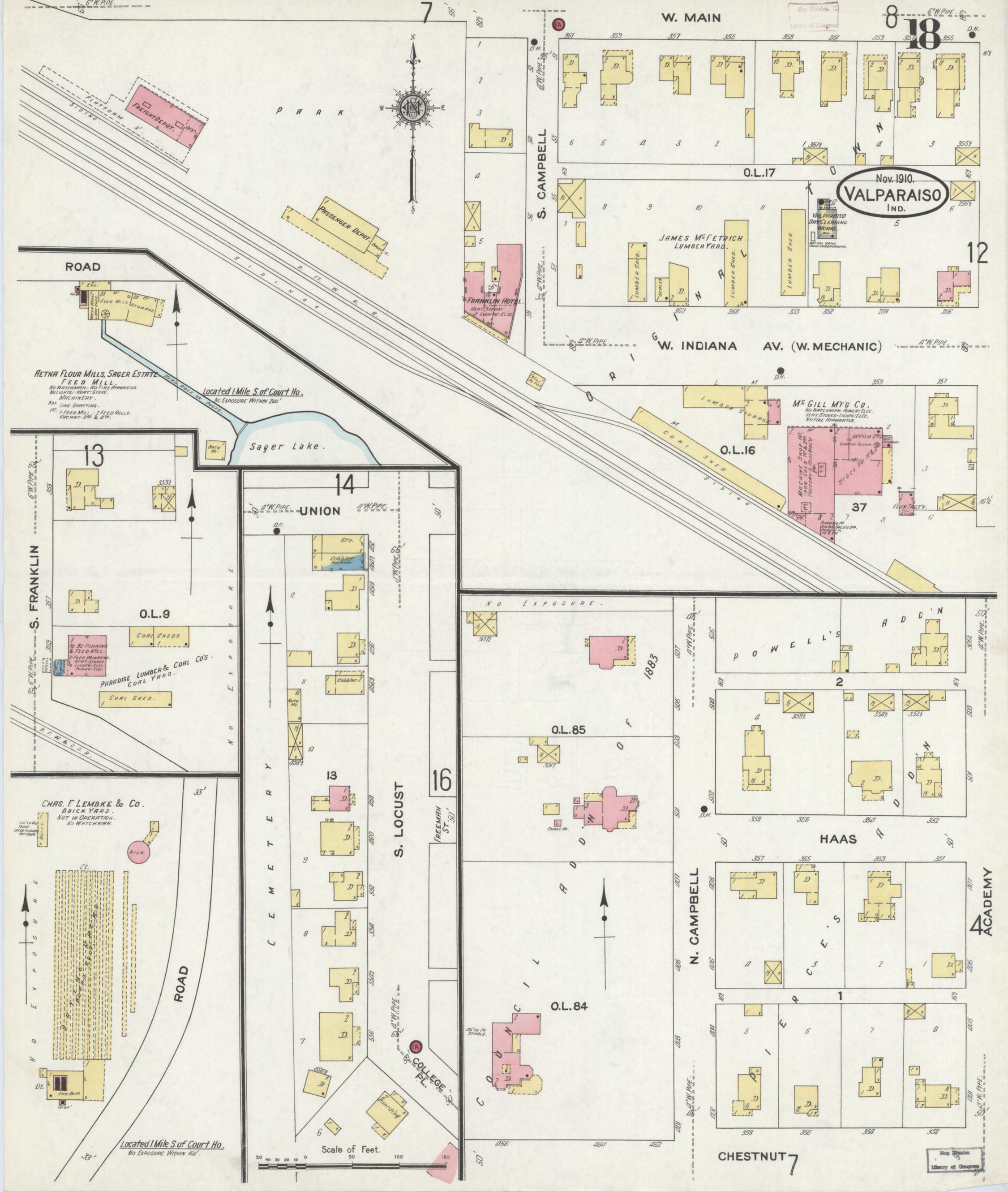
CYRUS

O.L. 24

Scale of Feet.

Library of Congress





Nov. 1910.  
**VALPARAISO**  
IND.

**AETNA FLOUR MILLS, SAGER ESTATE.**  
FEED MILL.  
NO WATCHMAN. NO FIRE APPARATUS.  
NO LIGHTS. HEAT: STOVE.  
MACHINERY.  
35' LINE SHAFING.  
1<sup>ST</sup>. FEED MILL. - 2 FEED ROLLS.  
VIBRANT - 3<sup>RD</sup> & 2<sup>ND</sup>.

Located 1 Mile S. of Court Ho.  
NO EXPOSURE WITHIN 200'

Sager Lake.

O.L.9

PARADISE LUMBER & COAL CO'S.  
COAL YARD.  
COAL SHED.

**CHAS. F. LEMBKE & Co.**  
BRICK YARD.  
NOT IN OPERATION.  
NO WATCHMAN.

ROAD

Located 1 Mile S. of Court Ho.  
NO EXPOSURE WITHIN 150'

Scale of Feet.  
0 50 100 150

W. MAIN

S. CAMPBELL

W. INDIANA AV. (W. MECHANIC)

S. FRANKLIN

S. LOCUST

N. CAMPBELL

ACADEMY

UNION

O.L.85

O.L.84

HAAS

CHESTNUT

18

12

13

14

2

1

7

7

8

16

1883

COLLEGE PL.

1

2

3

4

5

6

1

2

3

4

5

6

1

2

3

4

5

6

1

2

3

4

5

6

1

2

3

4

5

6

1

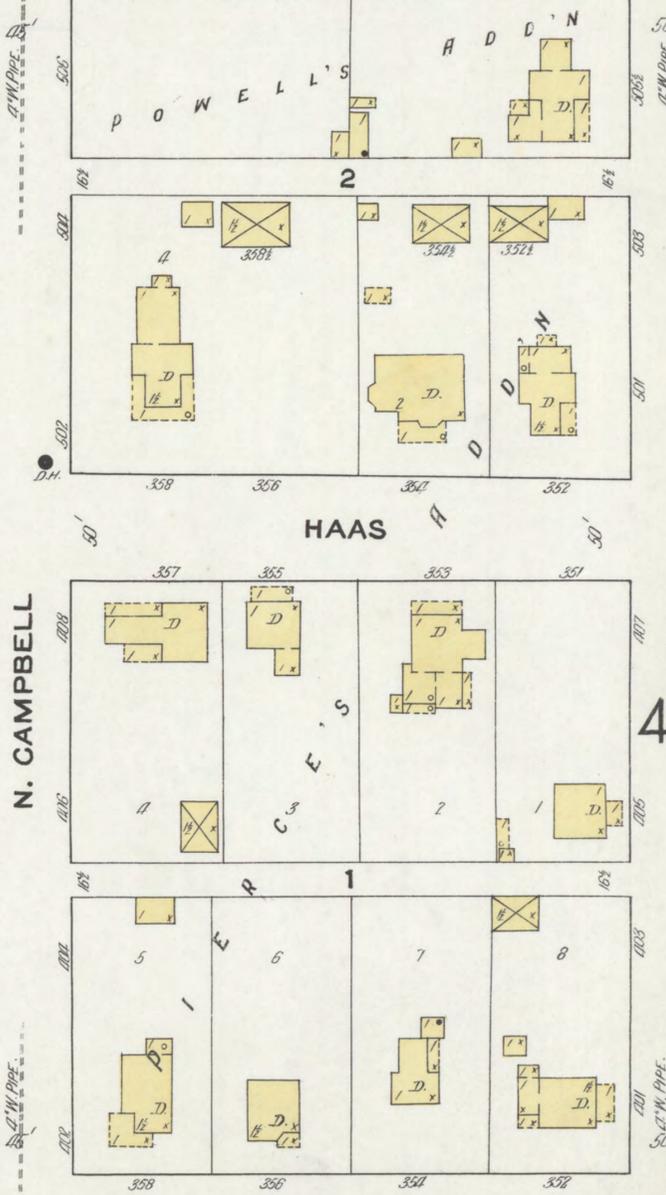
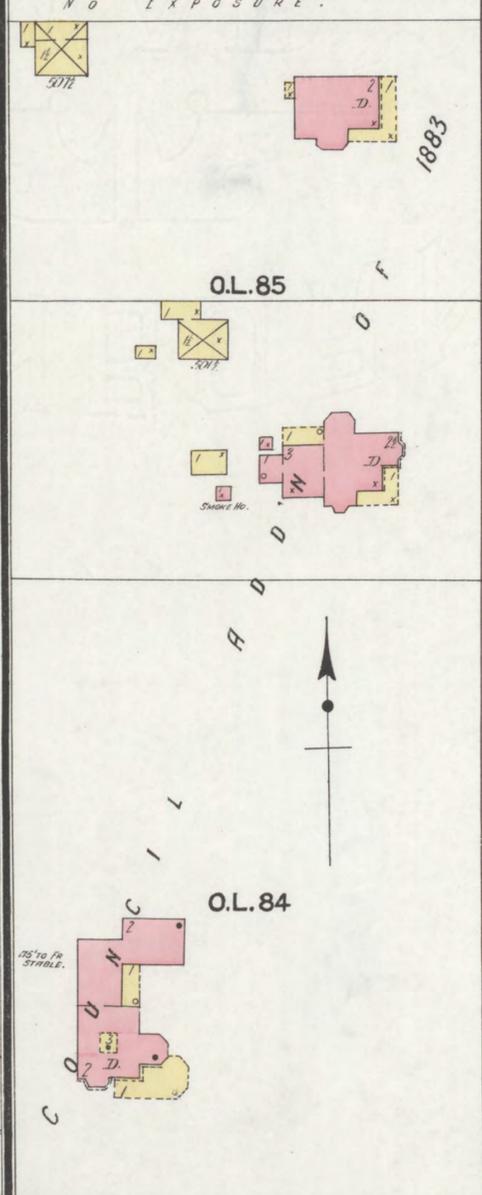
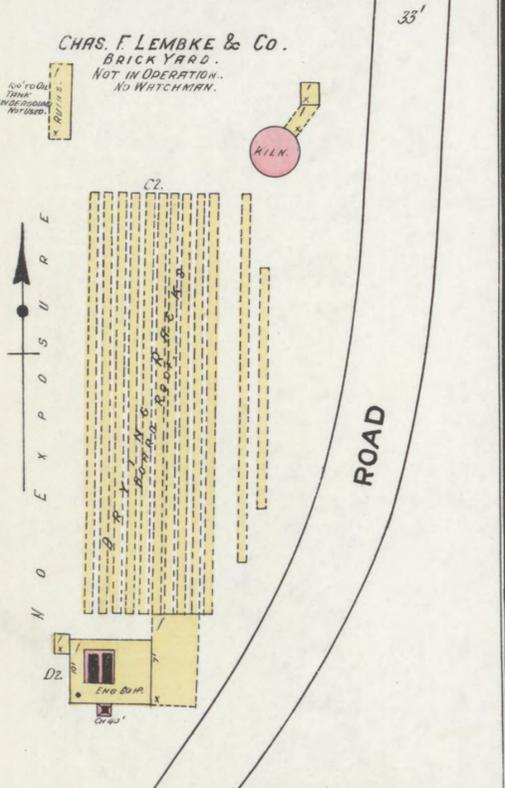
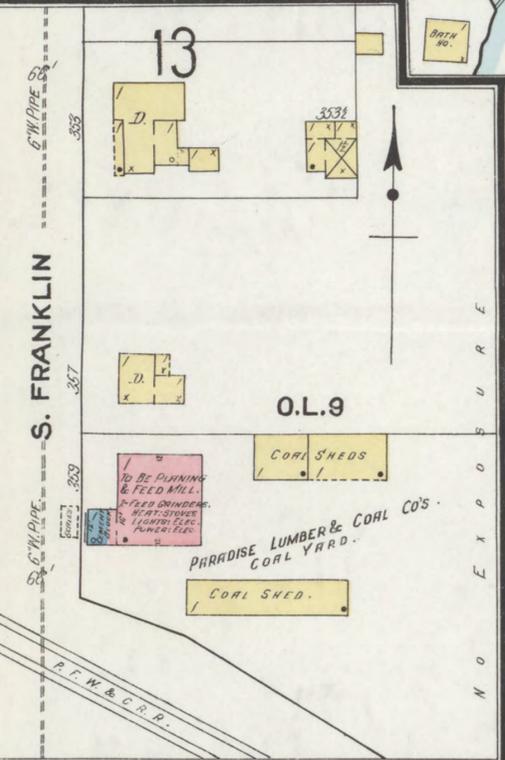
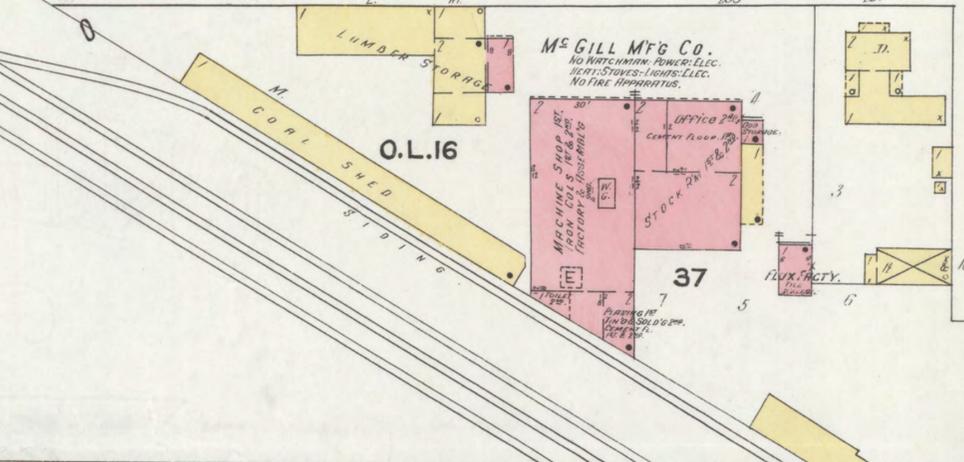
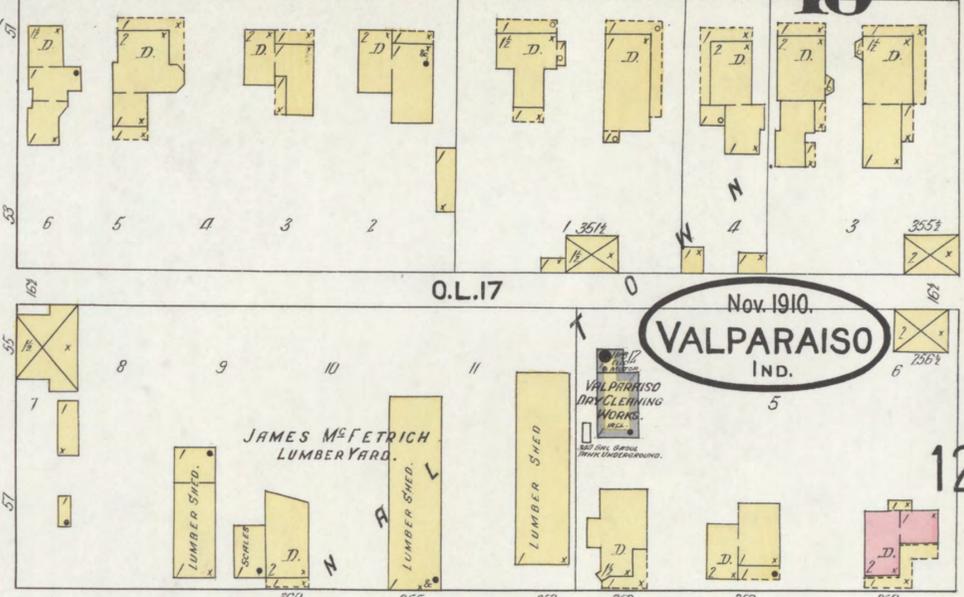
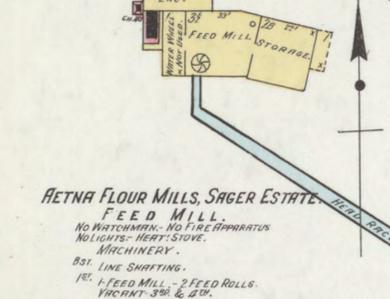


2

3

4

5

6



Map Division  
Library of Congress